

Appendix B

Existing Traffic Flows

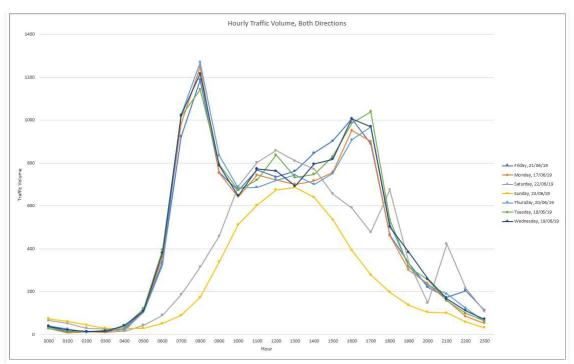
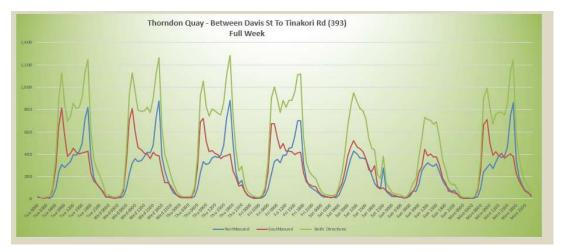


Figure 1 Traffic Volumes: Thorndon Quay - Mulgrave to Moore Street (June 2019)





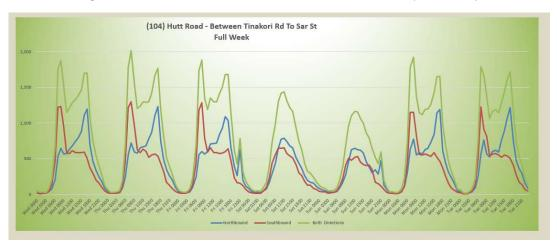


Figure 3 Traffic Volumes: Hutt Road – Tinakori Road to Sat Street (March 2019)

Figure 4 Traffic Volumes: Hutt Road – Aotea Quay to School Road (March 2019)

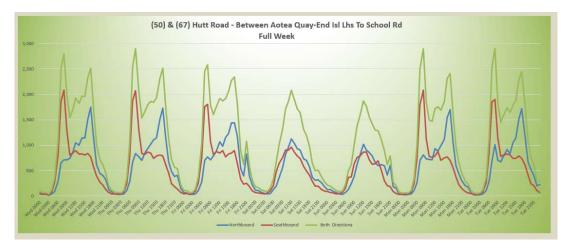


Figure 5 Traffic Volumes: Hutt Road – Westminster Street to Rangiora Avenue (February 2019)

