TRANSITIONAL CYCLEWAYS



NGAIO TRANSITIONAL TRAFFIC RESOLUTION DESIGN 07/10/2022

Absolutely Positively Wellington City Council Me Heke Ki Põneke

∧labley Tonkin+Taylor Isthmus.

TR180-22 Ngaio Transitional Cycleway (Kaiwharawhara Road, Old Porirua Road, Ngaio Gorge Road, Kenya Street, Crofton Road, Cameron Street, Sargeson Way, Marsh Way) Sheet 2 of 42

TRANSITIONAL CYCLEWAY NGAIO TRANSITIONAL

COLOUR.

TRAFFIC RESOLUTION ISSUE
DRAWING
GENERAL
 SCH-TC-NGAIO-DRG-TR-902000
SCH-TC-NGAIO-DRG-TR-902010
SCH-TC-NGAIO-DRG-TR-902011
KAIWHARAWHARA ROAD
SCH-TC-NGAIO-DRG-TR-902100
SCH-TC-NGAIO-DRG-TR-902110
SCH-TC-NGAIO-DRG-TR-902111
SCH-TC-NGAIO-DRG-TR-902112
SCH-TC-NGAIO-DRG-TR-902113
SCH-TC-NGAIO-DRG-TR-902114
SCH-TC-NGAIO-DRG-TR-902120
SCH-TC-NGAIO-DRG-TR-902121
SCH-TC-NGAIO-DRG-TR-902122
SCH-TC-NGAIO-DRG-TR-902123
SCH-TC-NGAIO-DRG-TR-902124
SCH-TC-NGAIO-DRG-TR-902130
SCH-TC-NGAIO-DRG-TR-902131
 SCH-TC-NGAIO-DRG-TR-902132
SCH-TC-NGAIO-DRG-TR-902133
 SCH-TC-NGAIO-DRG-TR-902134
CAMERON STREET
SCH-TC-NGAIO-DRG-TR-902200
SCH-TC-NGAIO-DRG-TR-902210
 SCH-TC-NGAIO-DRG-TR-902211
 SCH-TC-NGAIO-DRG-TR-902212
 SCH-TC-NGAIO-DRG-TR-902213
NGAIO GORGE ROAD
 SCH-TC-NGAIO-DRG-TR-902300
 SCH-TC-NGAIO-DRG-TR-902310
 SCH-TC-NGAIO-DRG-TR-902311
 SCH-TC-NGAIO-DRG-TR-902312
 SCH-TC-NGAIO-DRG-TR-902313
 SCH-TC-NGAIO-DRG-TR-902314
 SCH-TC-NGAIO-DRG-TR-902315
 SCH-TC-NGAIO-DRG-TR-902316
 SCH-TC-NGAIO-DRG-TR-902317
KENYA STREET
 SCH-TC-NGAIO-DRG-TR-902400
 SCH-TC-NGAIO-DRG-TR-902410
 SCH-TC-NGAIO-DRG-TR-902411
 SCH-TC-NGAIO-DRG-TR-902412
CROFTON ROAD
 SCH-TC-NGAIO-DRG-TR-902500
SCH TC NGAIO DRG TR 002510

٠	SCH-TC-NGAIO-DRG-TR-902500
-	COLL TO NOMO DOO TO 000540

- SCH-TC-NGAIO-DRG-TR-902510
 SCH-TC-NGAIO-DRG-TR-902511
- SCH-TC-NGAIO-DRG-TR-902512
- SCH-TC-NGAIO-DRG-TR-902513

REV TITLE C03 PROJECT COVERSHEET C05 DRAWING LIST & KEYPLAN C05 GENERAL NOTES & LEGEND C03 SECTION COVERSHEET C05 KAIWHARAWHARA ROAD - GENERAL ARRANGEMENT PLAN - STAGE 1 - SHEET 1 C05 KAIWHARAWHARA ROAD - GENERAL ARRANGEMENT PLAN - STAGE 1 - SHEET 2
 C05
 KAIWHARAWHARA ROAD - GENERAL ARRANGEMENT PLAN - STAGE 1 - SHEET 3

 C05
 KAIWHARAWHARA ROAD - GENERAL ARRANGEMENT PLAN - STAGE 1 - SHEET 4
 C05 KAIWHARAWHARA ROAD - GENERAL ARRANGEMENT PLAN - STAGE 1 - SHEET 5 C01 KAIWHARAWHARA ROAD - GENERAL ARRANGEMENT PLAN - STAGE 2 - SHEET 1 C01 KAIWHARAWHARA ROAD - GENERAL ARRANGEMENT PLAN - STAGE 2 - SHEET 2 C01 KAIWHARAWHARA ROAD - GENERAL ARRANGEMENT PLAN - STAGE 2 - SHEET 3 C01 KAIWHARAWHARA ROAD - GENERAL ARRANGEMENT PLAN - STAGE 2 - SHEET 4 C01 KAIWHARAWHARA ROAD - GENERAL ARRANGEMENT PLAN - STAGE 2 - SHEET 5 C01 KAIWHARAWHARA ROAD - GENERAL ARRANGEMENT PLAN - STAGE 3 - SHEET 1 C01 KAIWHARAWHARA ROAD - GENERAL ARRANGEMENT PLAN - STAGE 3 - SHEET 2 C01 KAIWHARAWHARA ROAD - GENERAL ARRANGEMENT PLAN - STAGE 3 - SHEET 3 C01 KAIWHARAWHARA ROAD - GENERAL ARRANGEMENT PLAN - STAGE 3 - SHEET 4 C01 KAIWHARAWHARA ROAD - GENERAL ARRANGEMENT PLAN - STAGE 3 - SHEET 5 C04 CAMERON STREET - SECTION COVERSHEET C04 CAMERON STREET - GENERAL ARRANGEMENT PLAN - SHEET 1 C04 CAMERON STREET - GENERAL ARRANGEMENT PLAN - SHEET 2 C01 CAMERON STREET - GENERAL ARRANGEMENT PLAN - SHEET 3 C01 CAMERON STREET - GENERAL ARRANGEMENT PLAN - SHEET 4 C03 NGAIO GORGE ROAD - SECTION COVERSHEET C03 NGAIO GORGE ROAD - GENERAL ARRANGEMENT PLAN - SHEET 1 C03 NGAIO GORGE ROAD - GENERAL ARRANGEMENT PLAN - SHEET 2 C03 NGAIO GORGE ROAD - GENERAL ARRANGEMENT PLAN - SHEET 3 C03 NGAIO GORGE ROAD - GENERAL ARRANGEMENT PLAN - SHEET 4 C03 NGAIO GORGE ROAD - GENERAL ARRANGEMENT PLAN - SHEET 5 C03 NGAIO GORGE ROAD - GENERAL ARRANGEMENT PLAN - SHEET 6 C03 NGAIO GORGE ROAD - GENERAL ARRANGEMENT PLAN - SHEET 7 C03 NGAIO GORGE ROAD - GENERAL ARRANGEMENT PLAN - SHEET 8


C03 KENYA STREET - SECTION COVERSHEET C03 KENYA STREET - GENERAL ARRANGEMENT LAYOUT PLAN - SHEET 1

- C03 KENYA STREET GENERAL ARRANGEMENT LAYOUT PLAN SHEET 2 C03 KENYA STREET - GENERAL ARRANGEMENT LAYOUT PLAN - SHEET 3

C03 CROFTON ROAD - SECTION COVERSHEET

- C03 CROFTON ROAD GENERAL ARRANGEMENT LAYOUT PLAN SHEET 1 C03 CROFTON ROAD - GENERAL ARRANGEMENT LAYOUT PLAN - SHEET 2
- C03 CROFTON ROAD GENERAL ARRANGEMENT LAYOUT PLAN SHEET 3
- C03 CROFTON ROAD GENERAL ARRANGEMENT LAYOUT PLAN SHEET 4





FILE LOCATION:

2

0-

OJECT:	TRANSITIONAL CYCLEWAYS NGAIO TRANSITIONAL							
TITLE:	DRAWING LIST & KEY PLAN							
JMENT:	SCH - TC - NGAIOT - DRG - TR - 902010	C05						

GENERAL NOTES:

OGO IN COLOUR.

0 10 10

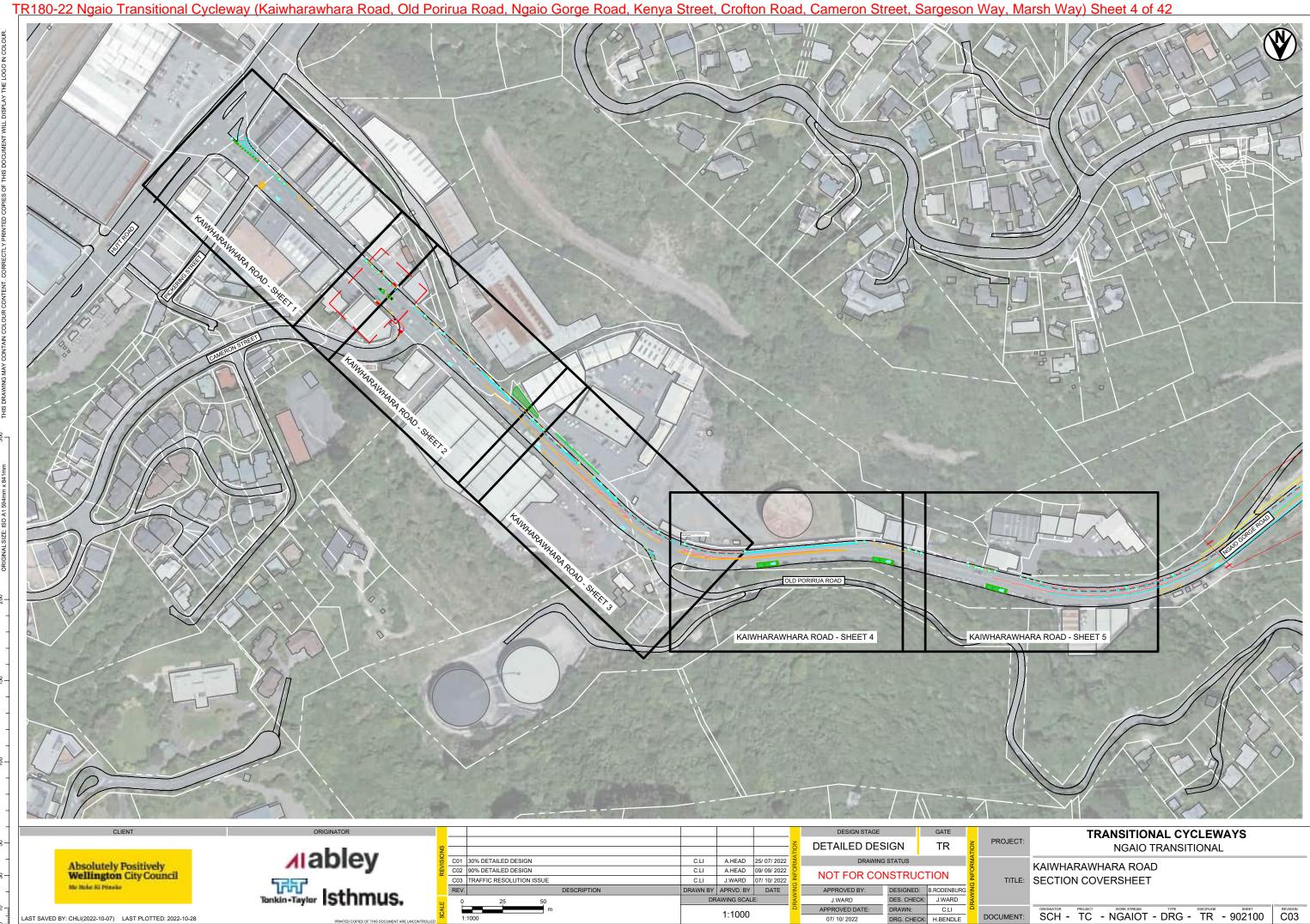
- 1. ALL DIMENSIONS ARE IN MILLIMETRES UNLESS NOTED OTHERWISE.
- AERIAL PHOTO SOURCED FROM LINZ DATA SERVICE https://data.linz.govt.nz/layer/105744-wellington-city-0075m-urban-aerial-photos-2021/>, LICENSED BY LINZ FOR RE-USE UNDER THE CREATIVE COMMONS ATTRIBUTION 4.0 NEW ZEALAND LICENCE (CC BY 4.0). ACCESSED 13/05/2022.
- CONTOURS SOURCED FROM WELLINGTON CITY COUNCIL <https://data-wcc.opendata.arcgis.com/datasets/WCC::wellington-cc-5m-contours-2017/>, ACCESSED 11/05/2022.
- PROPERTY BOUNDARIES SOURCED FROM LINZ DATA SERVICE https://data.linz.govt.nz/layer/51571-nz-parcels/>, LICENSED BY LINZ FOR RE-USE UNDER THE CREATIVE COMMONS ATTRIBUTION 4.0 NEW ZEALAND LICENCE (CC BY 4.0). ACCESSED 13/05/2022.
- WATER SERVICES SOURCED FROM WELLINGTON WATERS https://data-wellingtonwater.opendata.arcgis.com/maps/d70eead642bf49e393a3b199f0c63e8c/about, ACCESSED 11/05/2022.
- 6. COORDINATE DATUM: NZGD2000, WELLINGTON CIRCUIT COORDINATES. LEVEL DATUM: LINZ (MSL) WELLINGTON VERTICAL DATUM 1953.
- EXISTING KERB LINE SOURCED FROM WELLINGTON CITY COUNCIL https://data-wcc.opendata.arcgis.com/datasets/WCC::wcc-kerbs/>, ACCESSED 11/05/2022.

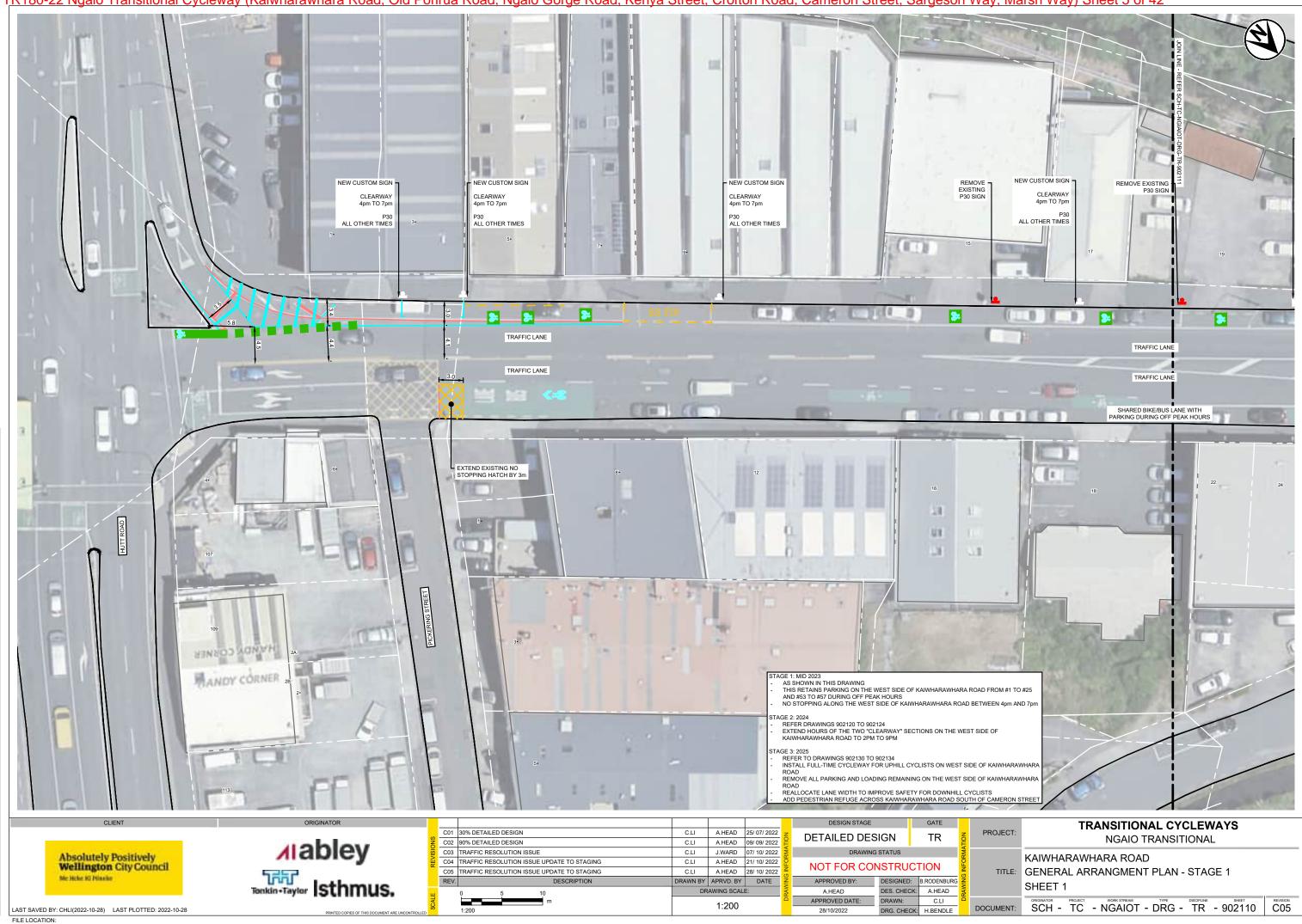
	—
	PARCEL BOUNDARY
	HOUSE EXTENT
130	PLOT NUMBER
	KERB - EXISTING
	KERB - NEW
	NEW CYCLIST LANES
	NEW / EXTENDED RAISED MEDIAN ISLAND
	NEW WHITE ROAD MARKING
	NEW WHITE DASH ROAD MARKING
	NON-STOPPING LINE
	NON-PASSING LINE
	EXISTING CONTINUOUS ROAD MARKING - TO BE REMOVED
"Then, David States States States States States States States States States States.	EXISTING DASH ROAD MARKING - TO BE REMOVED
	NEW KERB BUILDOUT AND PEDESTRIAN RAMP WITH TACTILE PAVERS
š	ROAD MARKING CYCLE
· · · ·	CYCLEWAY SEPARATOR WITH BOLLARD 2x BOLLARD
	ROAD MARKING GIVE WAY - WHITE
÷	NEW ROAD SIGN - SINGLE SIDED
I	NEW ROAD SIGN - DOUBLE SIDED
Ŧ	EXISTING ROAD SIGN
	NEW CUSTOM ROAD SIGN
	ROAD MARKING WARNING - WHITE
IIIII	ROAD MARKING PEDESTRIAN CROSSING - WHITE
******	ROAD MARKING DRAGONS TOOTH (CROSSING) - WHITE
	AECOM SLOPE STABILIZATION ROAD DESIGN
8	ROAD MARKING SHARROW - WHITE

GENERAL LEGEND

CLIENT	ORIGINATOR		30% DETAILED DESIGN			05/ 07/ 0000	DESIGN STAGE		GATE		TF	RANSITIONAL C	YCLEWAYS												
			<u>s</u>		i o la la vi		it a la las r		90% DETAILED DESIGN	C.LI C.LI		25/ 07/ 2022 09/ 09/ 2022	DETAILED DES	SIGN	TR 🚦	PROJECT:		NGAIO TRANS	SITIONAL						
Abcolutely Desitionly							Alabley	Alabley	Alabley	Alabley	Alabley			C03	TRAFFIC RESOLUTION ISSUE	C.LI	J.WARD	07/ 10/ 2022	DRAWING	RAWING STATUS			GENERAL NOTES & LEGEND		
Absolutely Positively Wellington City Council		5252	C04	TRAFFIC RESOLUTION ISSUE UPDATE								TO STAGING C.LI		21/ 10/ 2022	NOT FOR CO	NSTRUCT			GENERAL NO	TES & LEGEND					
			C05	TRAFFIC RESOLUTION ISSUE UPDATE				(<u>)</u>				TITLE:													
Me: Hoher H2 Primeline		Tenkin-Taylor Isthmus.		DESC	SCRIPTION DRAWN BY	APRVD. B	Y DATE	APPROVED BY:	DESIGNED:	B.RODENBURG															
The second se				Tonkin-Taylor Stnmus.		Tonkin-Taylor Stnmus.		Tonkin-Taylor Sunnus,		50 100	DF	RAWING SC	ALE:	A.HEAD	DES. CHECK:	A.HEAD									
		ξ 🗖	m		1:2000	<mark>، '</mark>	APPROVED DATE:	DRAWN:	C.LI		ORIGINATOR PROJECT	WORK STREAM TYPE	DISCIPLINE SHEET	REVISION											
LAST SAVED BY: CHLI(2022-10-26) LAST PLOTTED: 2022-10-26	PRINTED COPIES OF THIS DOCUMENT ARE UNCONTROLLED	⁰ 1:20	00		1.2000	,	28/10/2022	DRG. CHECK:	H.BENDLE	DOCUMENT:	SCH - IC	- NGAIOT - DRO	- IR - 902011	1 C05											

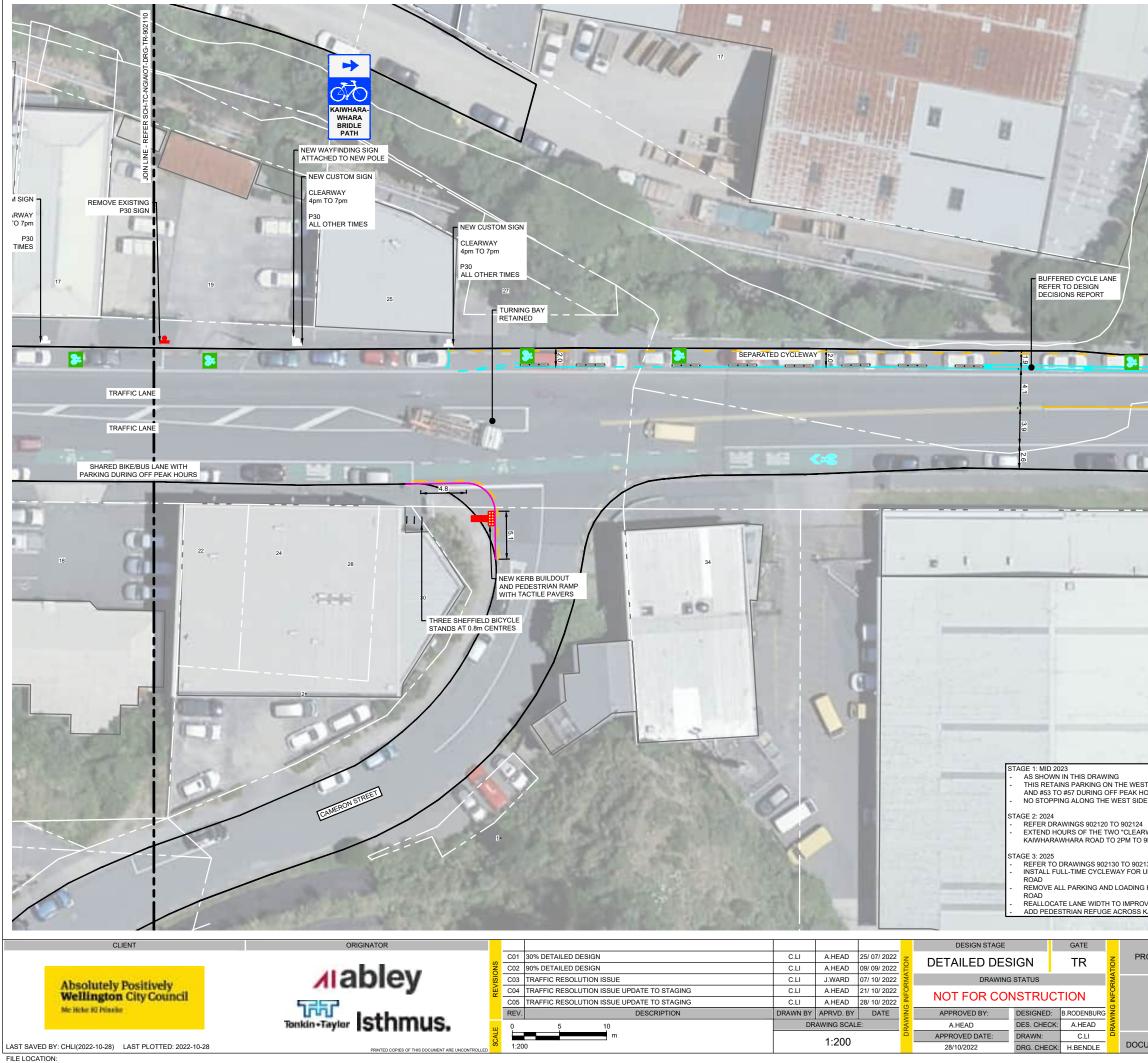
,	Marsh	Way) Sheet 3 d	of 42





9 。____ TR180-22 Ngaio Transitional Cycleway (Kaiwharawhara Road, Old Porirua Road, Ngaio Gorge Road, Kenya Street, Crofton Road, Cameron Street, Sargeson Way, Marsh Way) Sheet 5 of 42

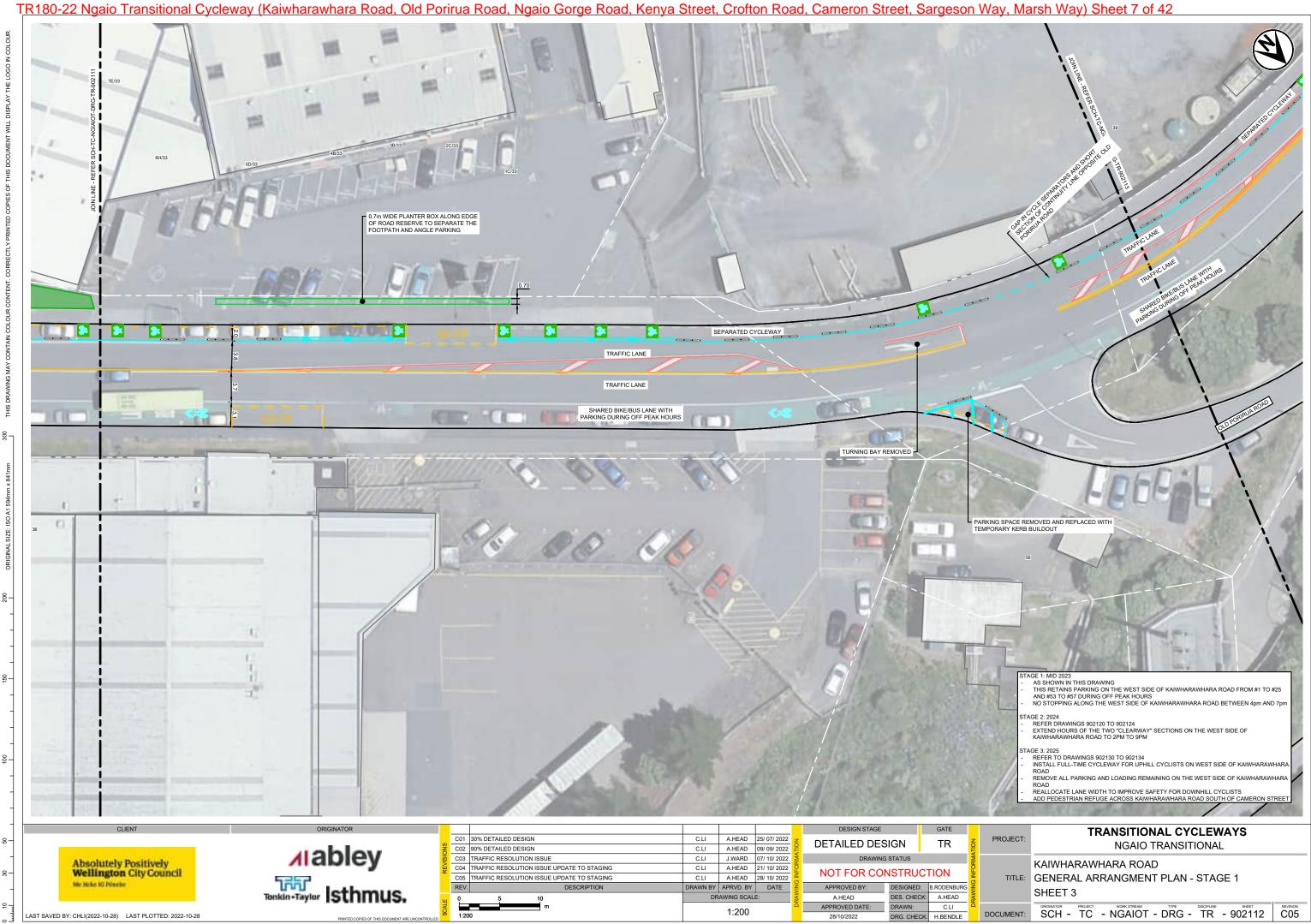
TR180-22 Ngaio Transitional Cycleway (Kaiwharawhara Road, Old Porirua Road, Ngaio Gorge Road, Kenya Street, Crofton Road, Cameron Street, Sargeson Way, Marsh Way) Sheet 6 of 42



9-

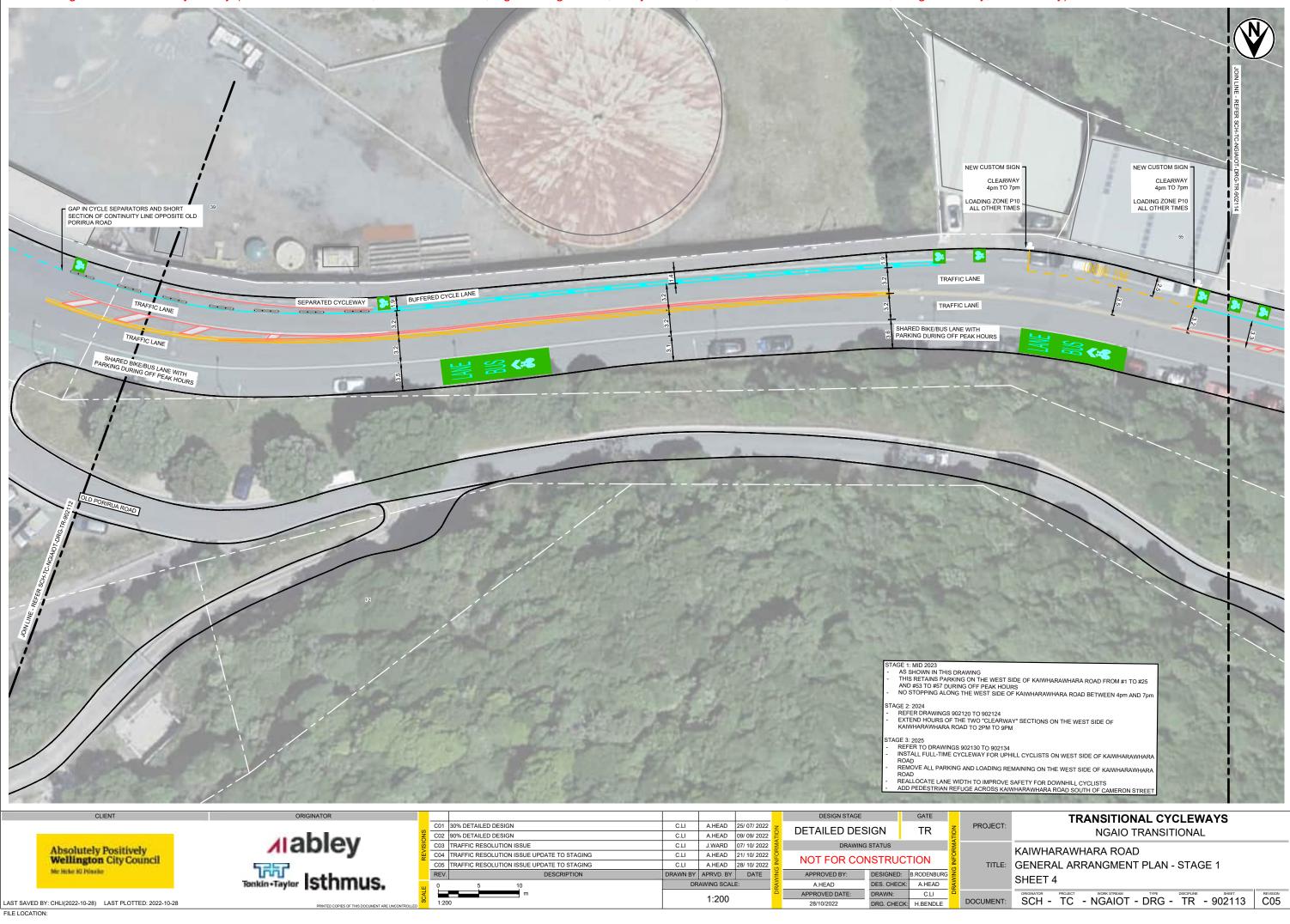
。____

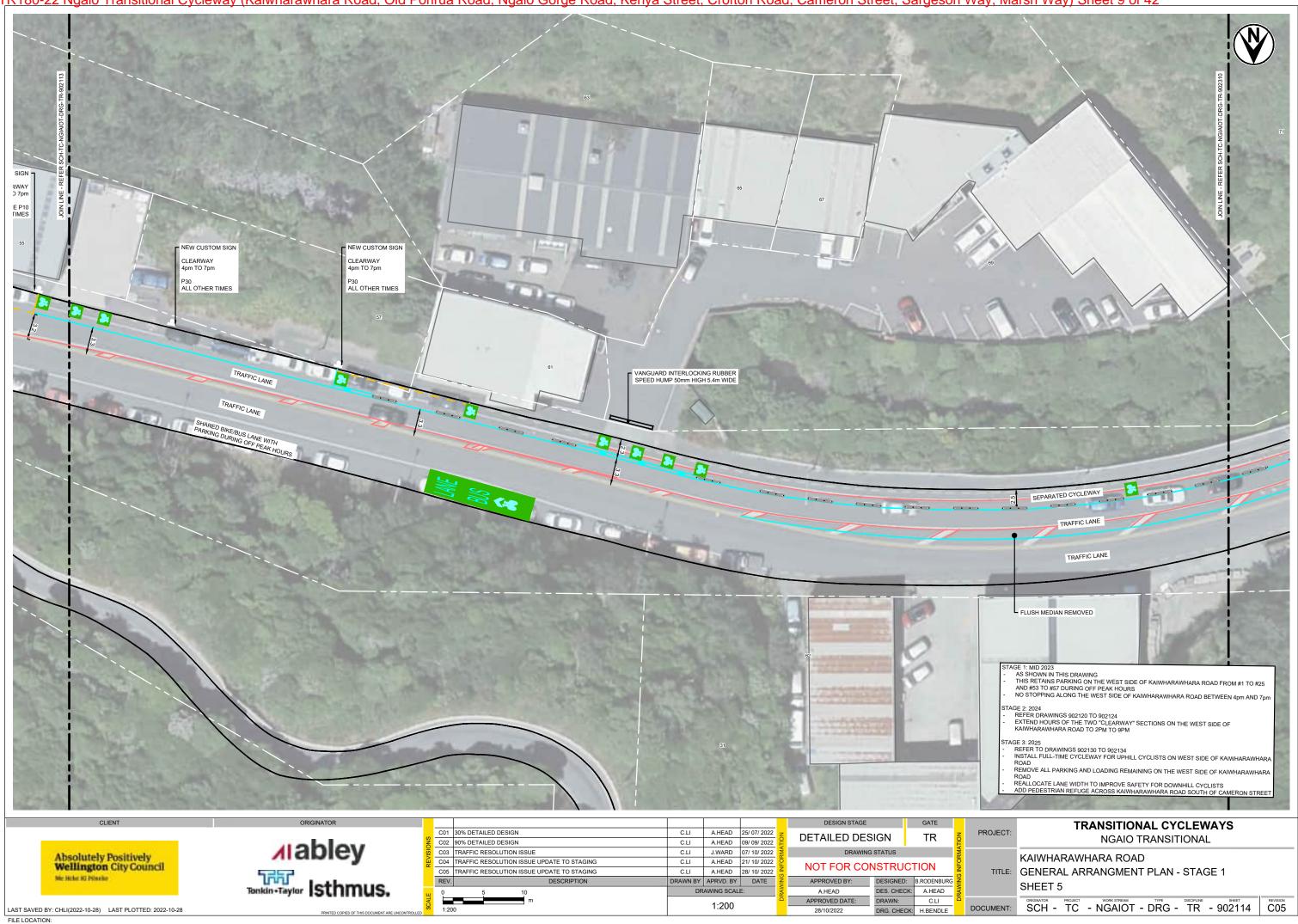
	PICNIC TABLE AND PLANTER BOXES TO CREATE MEETING AREA FOR LUNCHES EFIC. REFER TO PLACEMANING REPORT FOR DETAILS	0433
(0
1		8
1	TRAFFIC LANE SHARED BIKE/BUS LANE WITH	
-	PARKING DURING OFF PEAK HOURS	1
4	L. E. F. A. F.	
	36	
OURS	F KAIWHARAWHARA ROAD FROM #1 TO #25 WHARAWHARA ROAD BETWEEN 4pm AND 7pm	
9PM	CCTIONS ON THE WEST SIDE OF	
VE SAFETY	ING ON THE WEST SIDE OF KAIWHARAWHARA TY FOR DOWNHILL CYCLISTS YAWHARA ROAD SOUTH OF CAMERON STREET	
OJECT:	TRANSITIONAL CYCLEWAYS NGAIO TRANSITIONAL	
TITLE:	KAIWHARAWHARA ROAD GENERAL ARRANGMENT PLAN - STAGE 1 SHEET 2	
JMENT:	ORIGINATOR PROJECT WORKSTREAM TYPE DISCIPLINE SHEET	C05



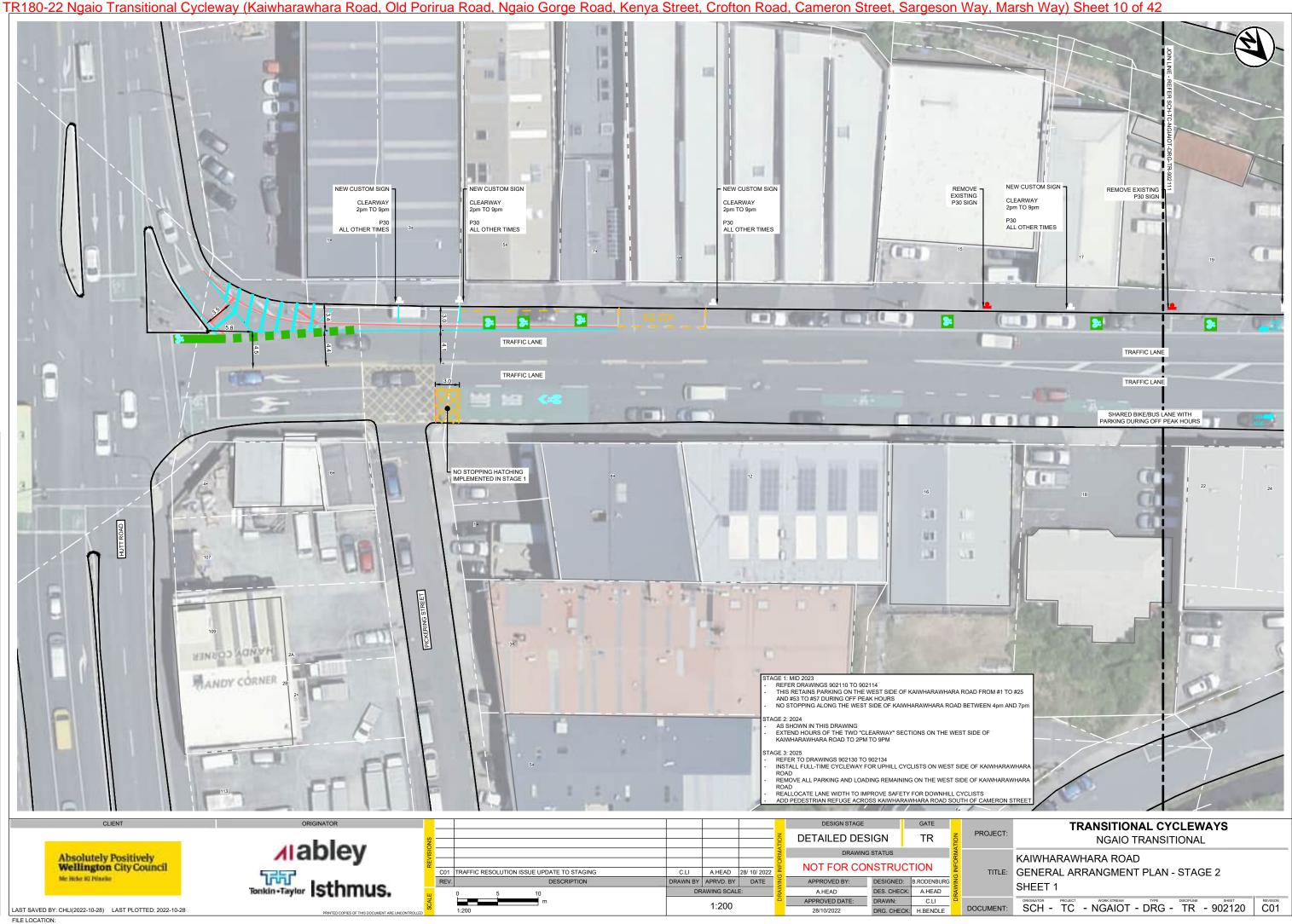
	ORIGINATOR	PROJECT	WORK STREAM	TYPE	DISCIPLINE	SHEET	REVISION
JMENT:	SCH -	тс	- NGAIOT	- DRG -	TR	- 902112	C05

TR180-22 Ngaio Transitional Cycleway (Kaiwharawhara Road, Old Porirua Road, Ngaio Gorge Road, Kenya Street, Crofton Road, Cameron Street, Sargeson Way, Marsh Way) Sheet 8 of 42





TR180-22 Ngaio Transitional Cycleway (Kaiwharawhara Road, Old Porirua Road, Ngaio Gorge Road, Kenya Street, Crofton Road, Cameron Street, Sargeson Way, Marsh Way) Sheet 9 of 42



9

。____

TR180-22 Ngaio Transitional Cycleway (Kaiwharawhara Road, Old Porirua Road, Ngaio Gorge Road, Kenya Street, Crofton Road, Cameron Street, Sargeson Way, Marsh Way) Sheet 11 of 42

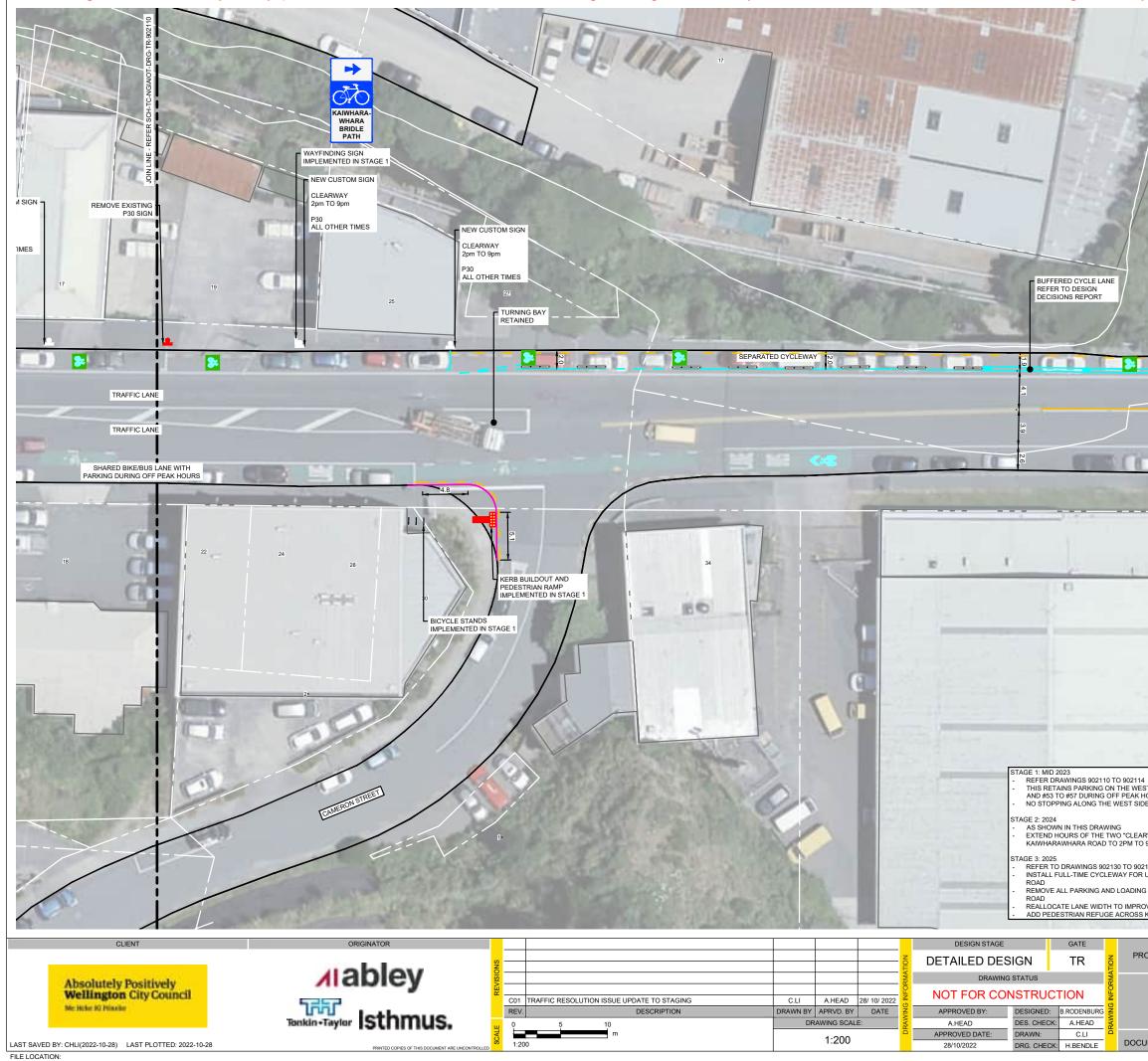
OGO IN COLOUR

Ч

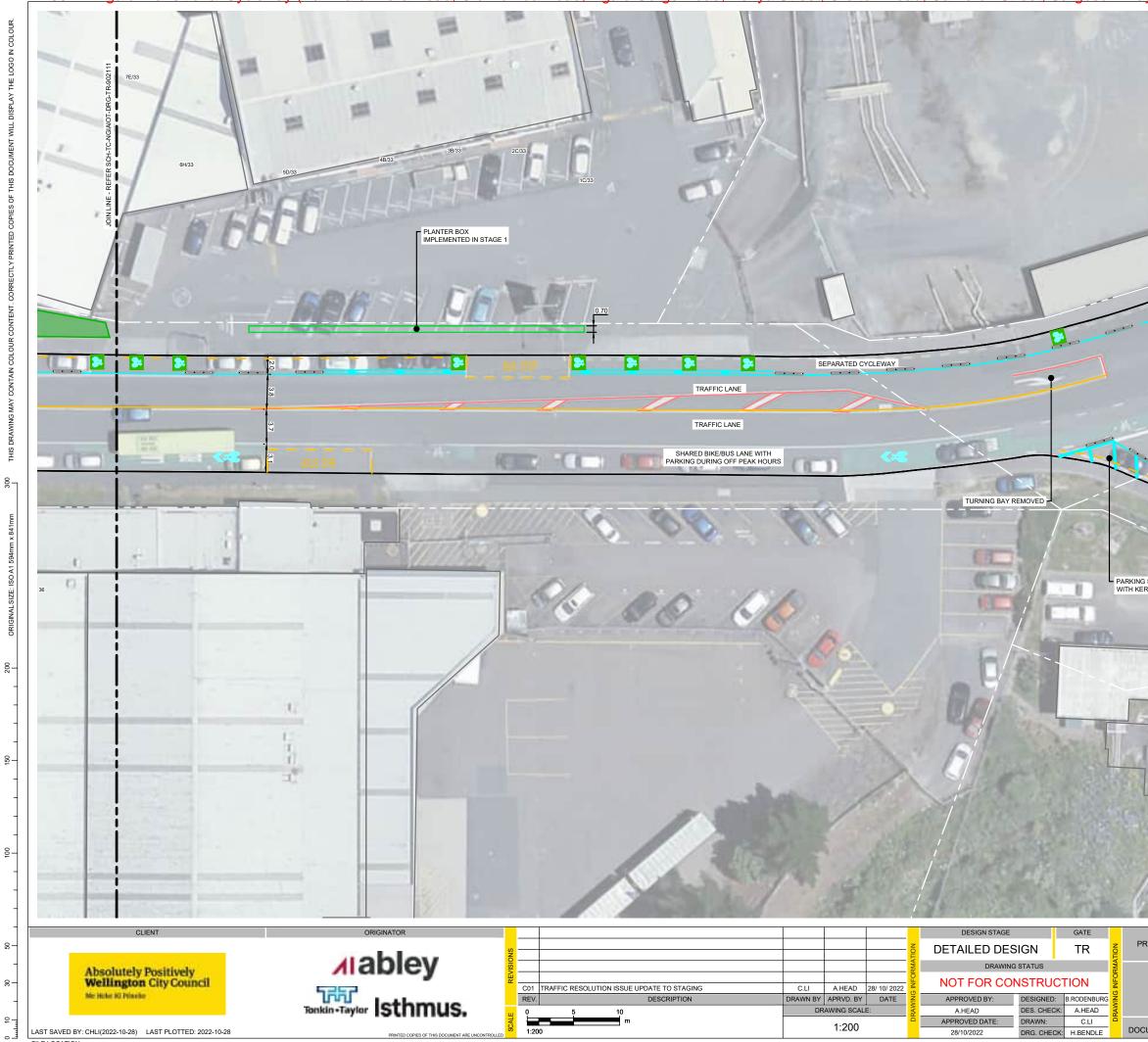
S

9-

。]



	PICNIC TABLE AND PLANTER BOXES IMPLEMENTED IN STAGE		JOIN LINE - REFER SCH-TC-NGIAIOT-DRG-TR-902112
_	TRAFFIC LANE		
	TRAFFIC LANE		-
	SHARED BIKE/BUS LANE WITH PARKING DURING OFF PEAK HOURS		
			1 Carlonal
	1	T.	÷.
		36	
		-	
IOURS	KAIWHARAWHARA ROAD FROM #1 TO #25 HARAWHARA ROAD BETWEEN 4pm AND 7pm		
RWAY" SEC 9PM	CTIONS ON THE WEST SIDE OF		
134 UPHILL CY	CLISTS ON WEST SIDE OF KAIWHARAWHARA	1. 2.	
VE SAFET	IG ON THE WEST SIDE OF KAIWHARAWHARA Y FOR DOWNHILL CYCLISTS WHARA ROAD SOUTH OF CAMERON STREET		
OJECT:	TRANSITION/ NGAIO TE	AL CYCLEV RANSITIONA	
TITLE:	KAIWHARAWHARA ROAD GENERAL ARRANGMENT SHEET 2		
JMENT:	ORIGINATOR PROJECT WORK STREAM SCH - TC - NGAIOT -	DRG - TR	



LAST SAVED BY: CHLI(2022-10-28) LAST PLOTTED: 2022-10-28 FILE LOCATION:

80

20

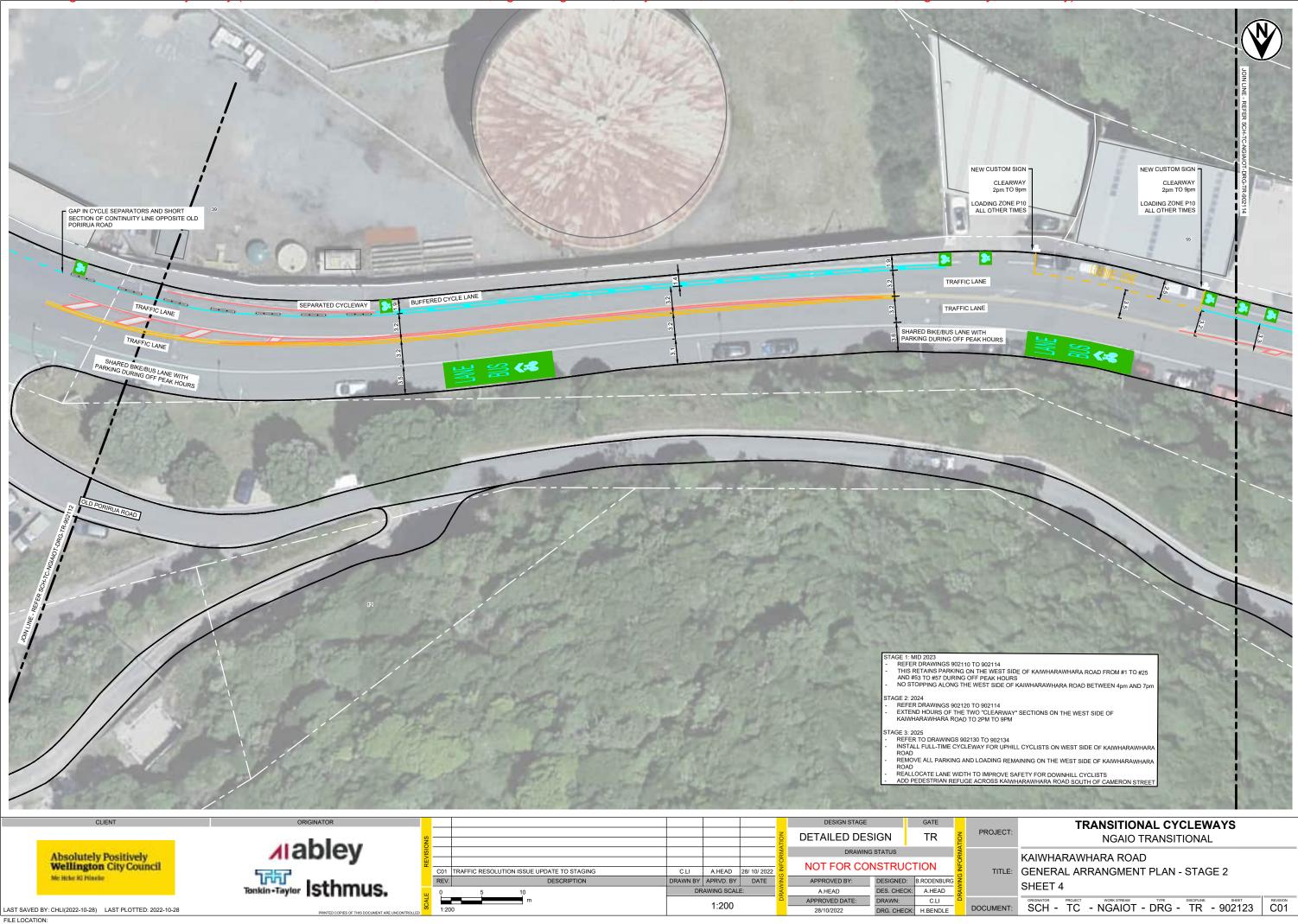
20

8

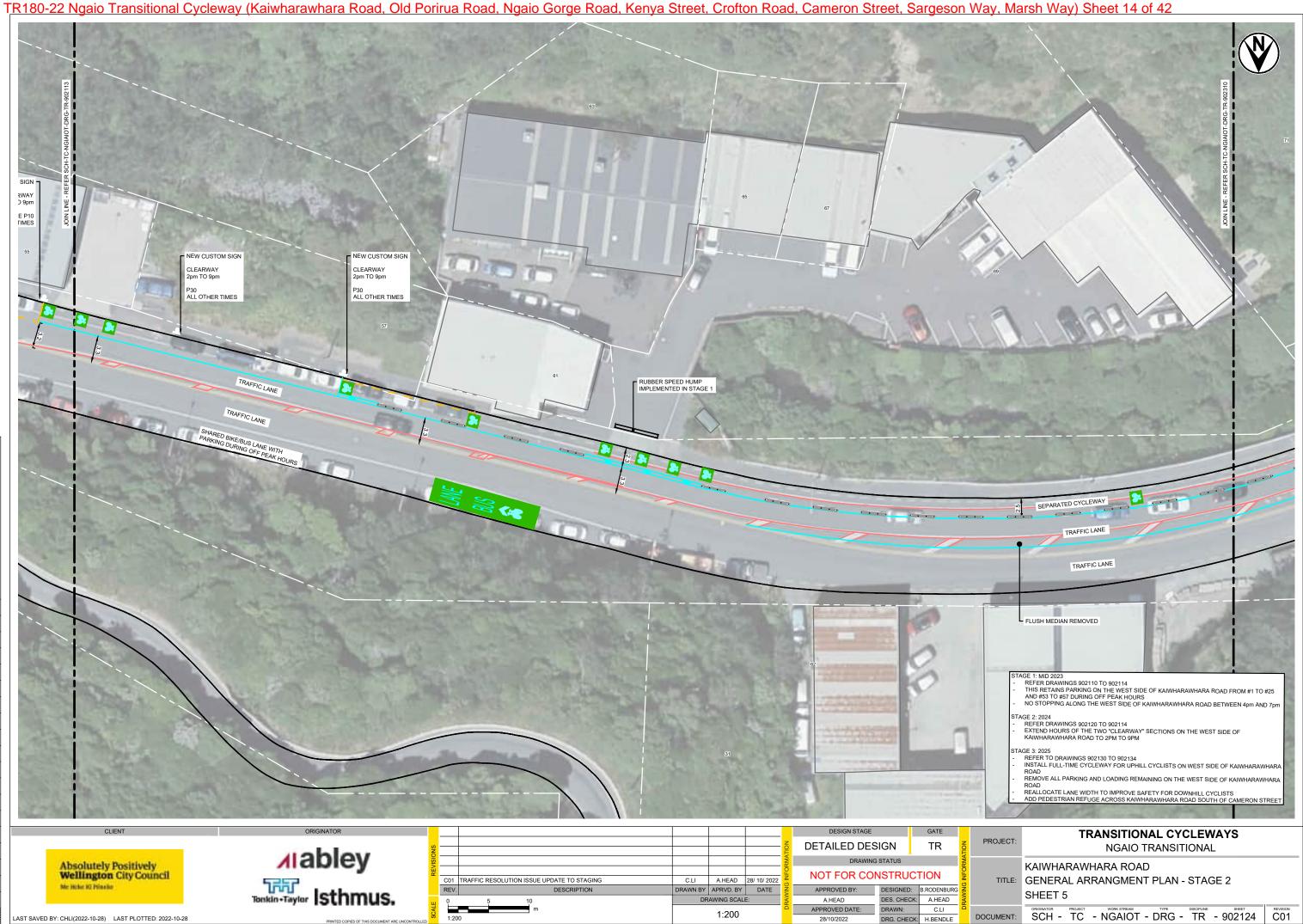
```
TR180-22 Ngaio Transitional Cycleway (Kaiwharawhara Road, Old Porirua Road, Ngaio Gorge Road, Kenya Street, Crofton Road, Cameron Street, Sargeson Way, Marsh Way) Sheet 12 of 42
```

	and the second s
	Inverticiante Inverticiante Inverticiante Province annue of team victors
	DOVED AND REPLACED
50	UT IN STAGE 1
ST.	AGE 1: MID 2023 REFER DRAWINGS 902110 TO 902114 THIS RETAINS PARKING ON THE WEST SIDE OF KAIWHARAWHARA ROAD FROM #1 TO #25 AND #53 TO #57 DURING OFF PEAK HOURS NO STOPPING ALONG THE WEST SIDE OF KAIWHARAWHARA ROAD BETWEEN 4pm AND 7pm AGE 2: 2024 REFER DRAWINGS 902120 TO 902114 EXTEND HOURS OF THE TWO "CLEARWAY" SECTIONS ON THE WEST SIDE OF KAIWHARAWHARA ROAD TO 2PM TO 9PM AGE 3: 2025 REFER TO DRAWINGS 902130 TO 902134 INSTALL FULL-TIME CYCLEWAY FOR UPHILL CYCLISTS ON WEST SIDE OF KAIWHARAWHARA ROAD REMOVE ALL PARKING AND LOADING REMAINING ON THE WEST SIDE OF KAIWHARAWHARA ROAD REALLOCATE LANE WIDTH TO IMPROVE SAFETY FOR DOWNHILL CYCLISTS ADD PEDESTRIAN REFUGE ACROSS KAIWHARAWHARA ROAD SOUTH OF CAMERON STREET
PROJECT: TITLE:	TRANSITIONAL CYCLEWAYS NGAIO TRANSITIONALKAIWHARAWHARA ROAD GENERAL ARRANGMENT PLAN - STAGE 2 SHEET 3
DOCUMENT:	ORIGINATOR PROJECT WORK STREAM TYPE DISCIPLINE SHEET CO1

TR180-22 Ngaio Transitional Cycleway (Kaiwharawhara Road, Old Porirua Road, Ngaio Gorge Road, Kenya Street, Crofton Road, Cameron Street, Sargeson Way, Marsh Way) Sheet 13 of 42



IENT:	SCH -	PROJECT TC	- NGAIOT	- DRG -	TR	- 902123	C01



30-22 Ng	gaio Transitional (/ (Kaiwharawhara Road,	Old Porirua Road, No	aio Goro	ge Road, Ken	ya Street, Crofton Road	, Cameron Street, Sa	irgeson Wa	y, Marsh Way	/) Sheet 14 of 42

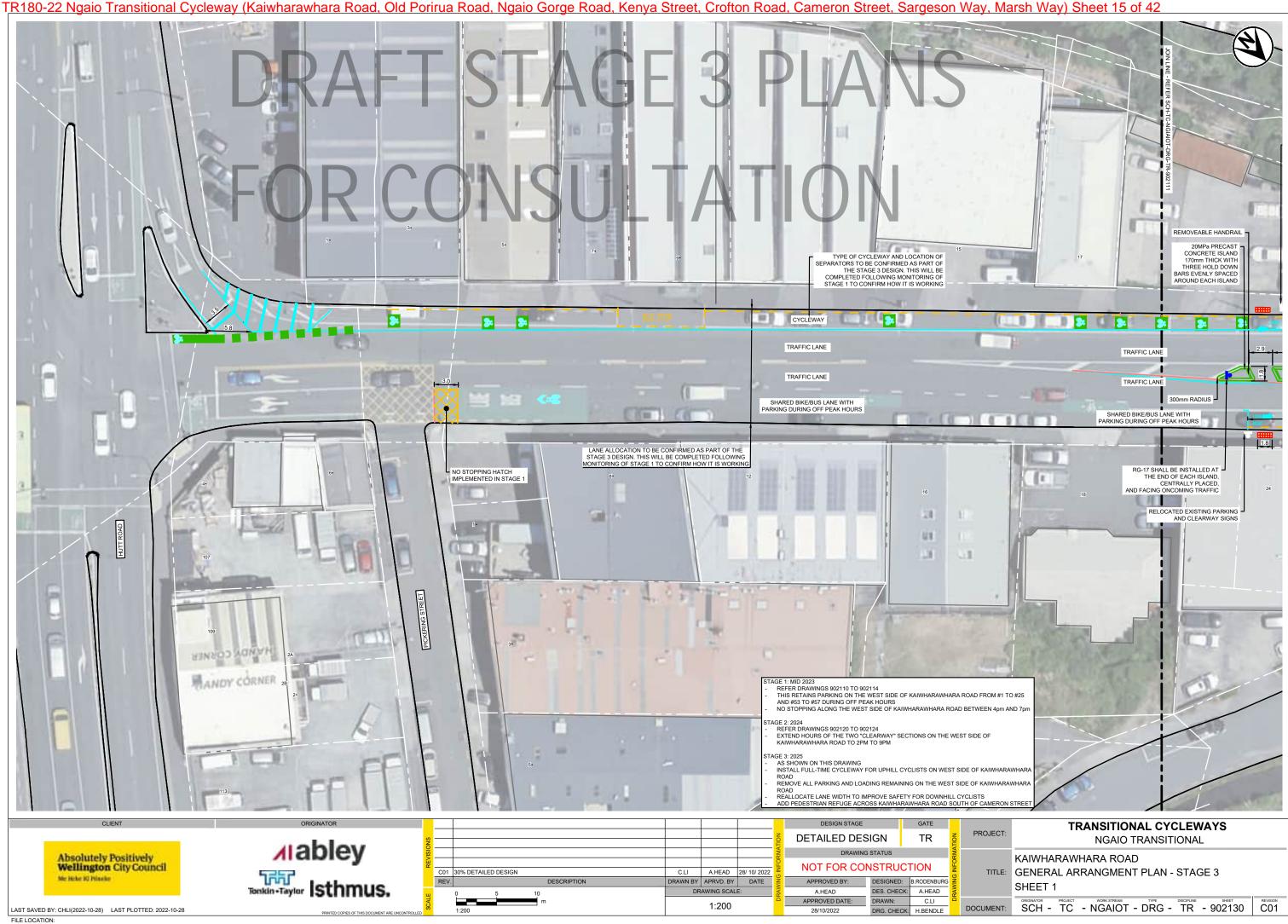
COLOUR.

OGO IN

8

9

0



9-

。____

TR180-22 Ngaio Transitional Cycleway (Kaiwharawhara Road, Old Porirua Road, Ngaio Gorge Road, Kenya Street, Crofton Road, Cameron Street, Sargeson Way

COLOUR.

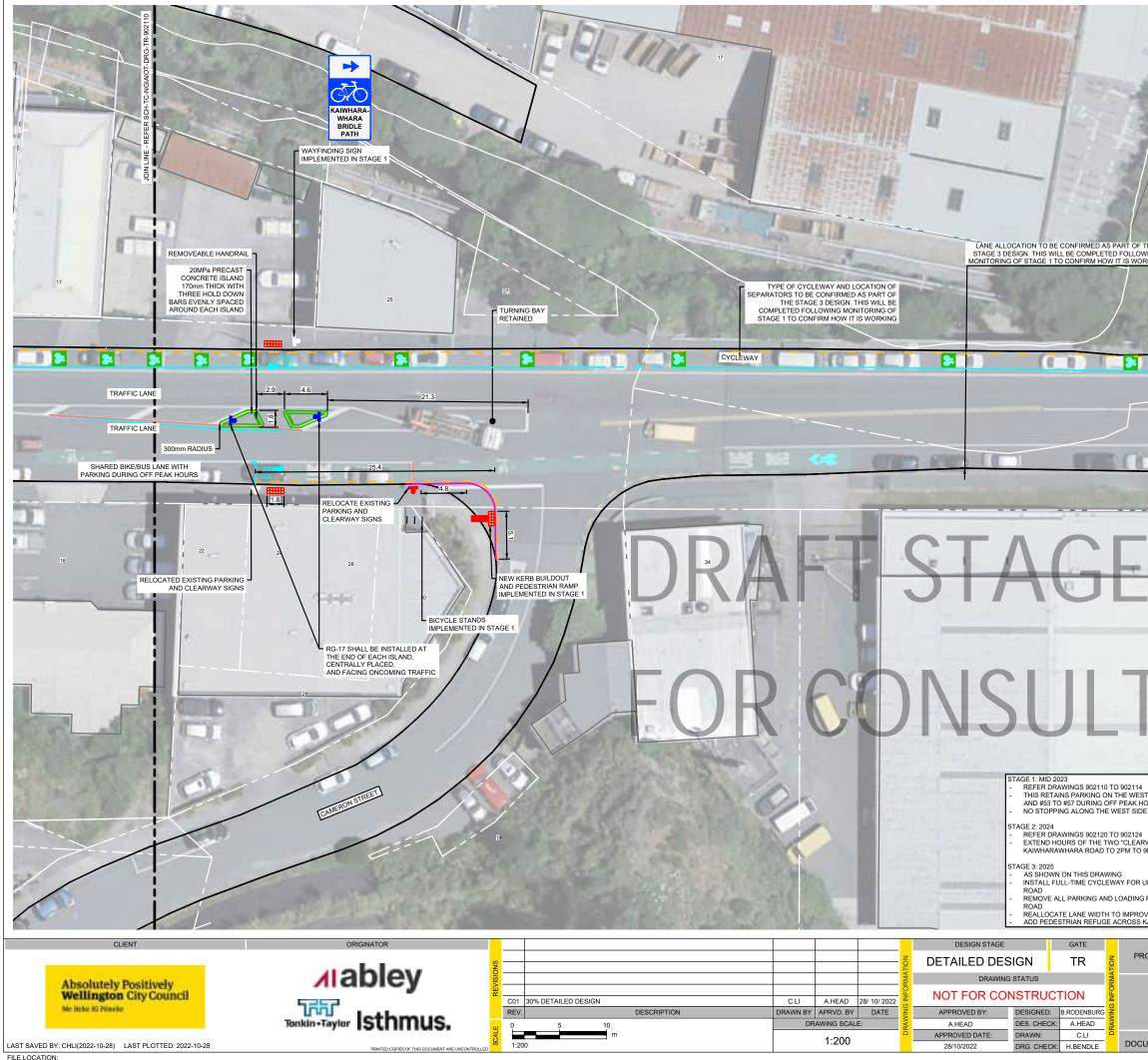
OGO IN 0

뽀

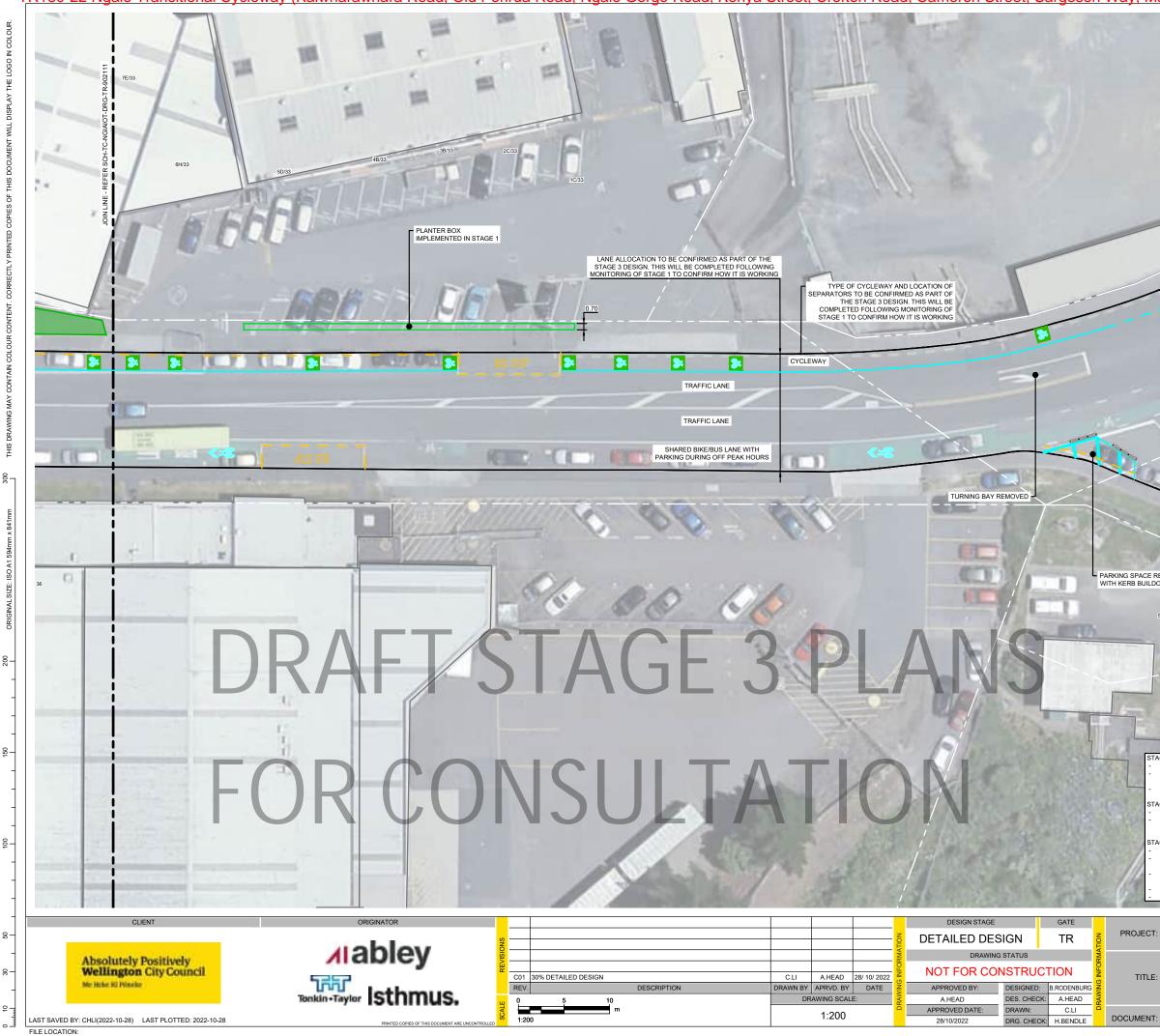
ğ

₽-

。____



Way, Marsh Way) Sheet 16 of 42	
POPUPE PEPEroport Provide And Band And And And And And And And And And A	BH/33
	8
TRAFFIC LANE	
TRAFFIC LANE	
SHARED BIKE/BUS LANE WITH PARKING DURING OFF PEAK HOURS	4 20
AND A DESCRIPTION OF A	Printer St.
E 3 PLAN TATION	S
D 902114 THE WEST SIDE OF KAIWHARAWHARA ROAD FROM #1 TO #25 PEAK HOURS VEST SIDE OF KAIWHARAWHARA ROAD BETWEEN 4pm AND 7pm D 902124 D *CLEARWAY* SECTIONS ON THE WEST SIDE OF 2PM TO 9PM	
AY FOR UPHILL CYCLISTS ON WEST SIDE OF KAIWHARAWHARA	
O IMPROVE SAFETY FOR DOWNHILL CYCLISTS CCROSS KAIWHARAWHARA ROAD SOUTH OF CAMERON STREET	5
PROJECT: TRANSITIONAL CYCLEWAYS NGAIO TRANSITIONAL	
KAIWHARAWHARA ROAD GENERAL ARRANGMENT PLAN - STAGE 3 SHEET 2	REVISION
DOCUMENT: OCCATT PROJECT WORKSTREAM TYPE DESCREAME SHEET	C01



TR180-22 Ngaio Transitional Cycleway (Kaiwharawhara Road, Old Porirua Road, Ngaio Gorge Road, Kenya Street, Crofton Road, Cameron Street, Sargeson Way, Marsh Way) Sheet 17 of 42

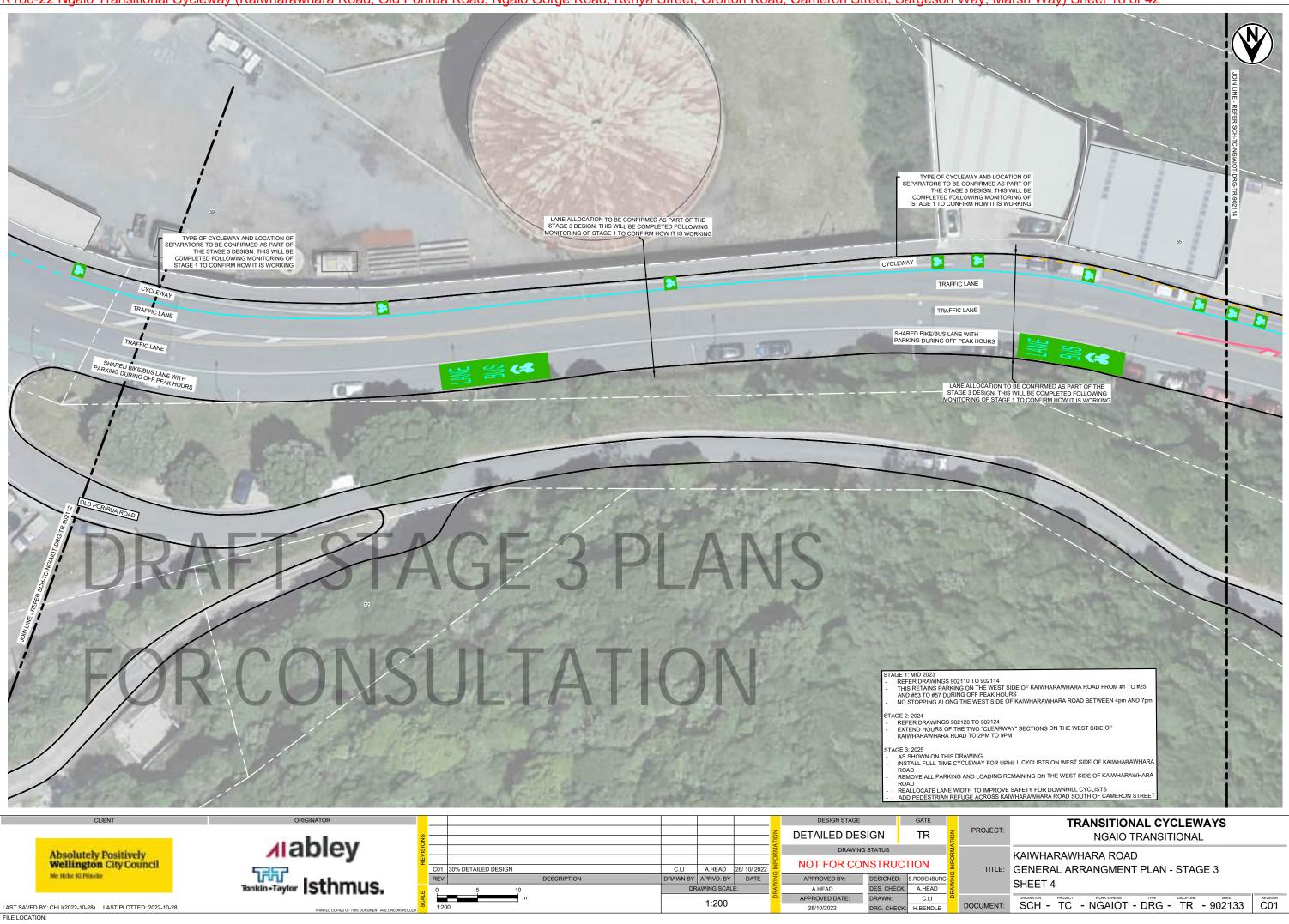
	a dami un tie in neizera scan i contradicio di museri te
	CANGE ST
	Resource
/	COLENNA
	RAFFIC
-	ReaffCLARE REAFFCLARE REAFFCLARE REPORT DIRING OFF FEAN HOURS
	PART
	(
	an porman read
	The fill
SPACE RE	MOVED AND REPLACED
SI	
	E 1: MID 2023 REFER DRAWINGS 902110 TO 902114 THIS RETAINS PARKING ON THE WEST SIDE OF KAIWHARAWHARA ROAD FROM #1 TO #25
STAC	AND #53 TO #57 DURING OFF PEAK HOURS NO STOPPING ALONG THE WEST SIDE OF KAIWHARAWHARA ROAD BETWEEN 4pm AND 7pm SE 2: 2024 REFER DRAWINGS 902120 TO 902124 EXTEND HOURS OF THE TWO "CLEARWAY" SECTIONS ON THE WEST SIDE OF
STAC	KAIWHARAWHARA ROAD TO 2PM TO 9PM SE 3: 2025 AS SHOWN ON THIS DRAWING INSTALL FULL-TIME CYCLEWAY FOR UPHILL CYCLISTS ON WEST SIDE OF KAIWHARAWHARA ROAD
14	REMOVE ALL PARKING AND LOADING REMAINING ON THE WEST SIDE OF KAIWHARAWHARA ROAD REALLOCATE LANE WIDTH TO IMPROVE SAFETY FOR DOWNHILL CYCLISTS ADD PEDESTRIAN REFUGE ACROSS KAIWHARAWHARA ROAD SOUTH OF CAMERON STREET
ROJECT:	TRANSITIONAL CYCLEWAYS NGAIO TRANSITIONAL
TITLE:	KAIWHARAWHARA ROAD GENERAL ARRANGMENT PLAN - STAGE 3 SHEET 3

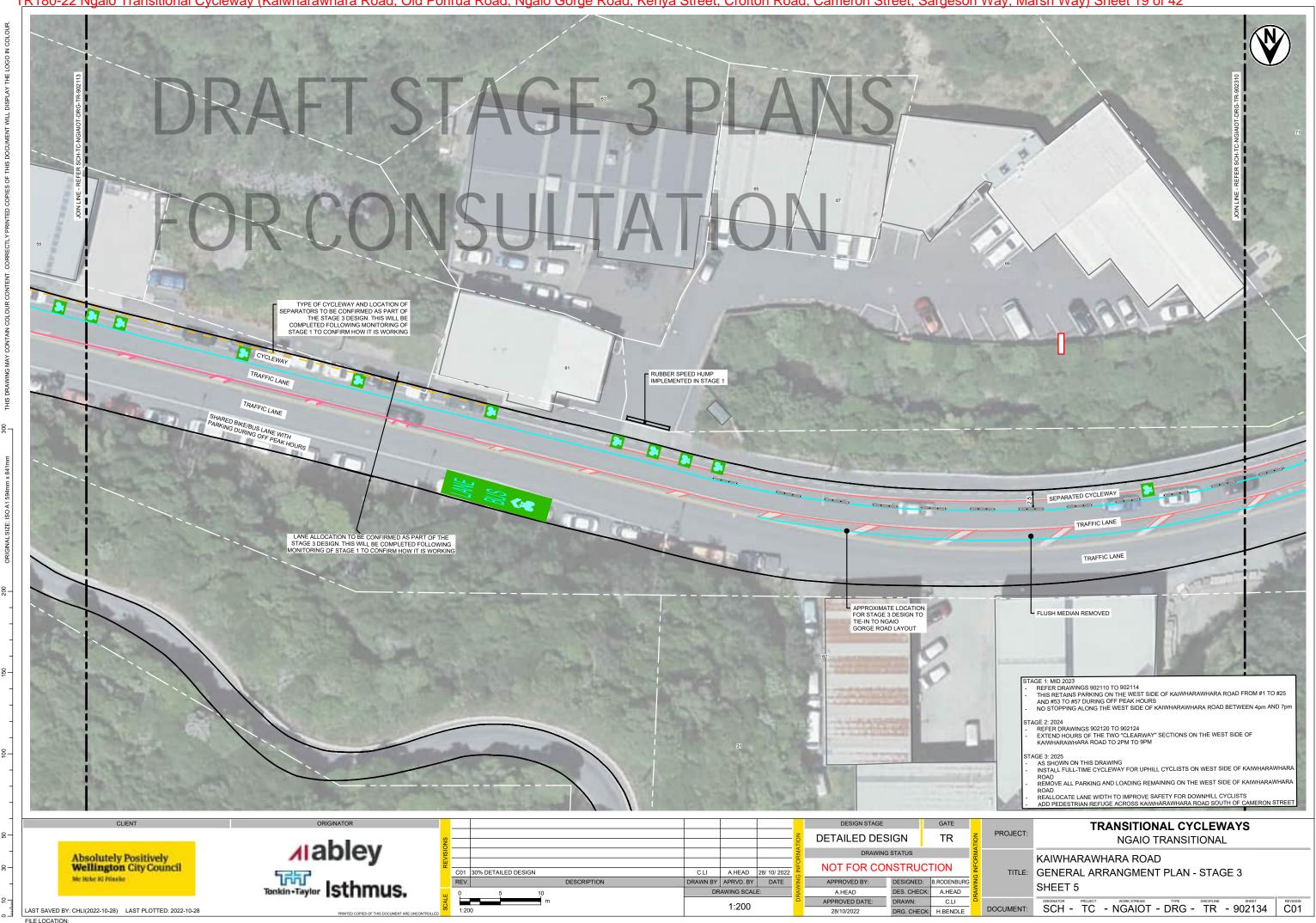
ORIGINATOR PROJECT - WORK STREAM TYPE DISCIPLINE SHEET REVISION SCH - TC - NGAIOT - DRG - TR - 902132

TR180-22 Ngaio Transitional Cycleway (Kaiwharawhara Road, Old Porirua Road, Ngaio Gorge Road, Kenya Street, Crofton Road, Cameron Street, Sargeson Way, Marsh Way) Sheet 18 of 42

₽

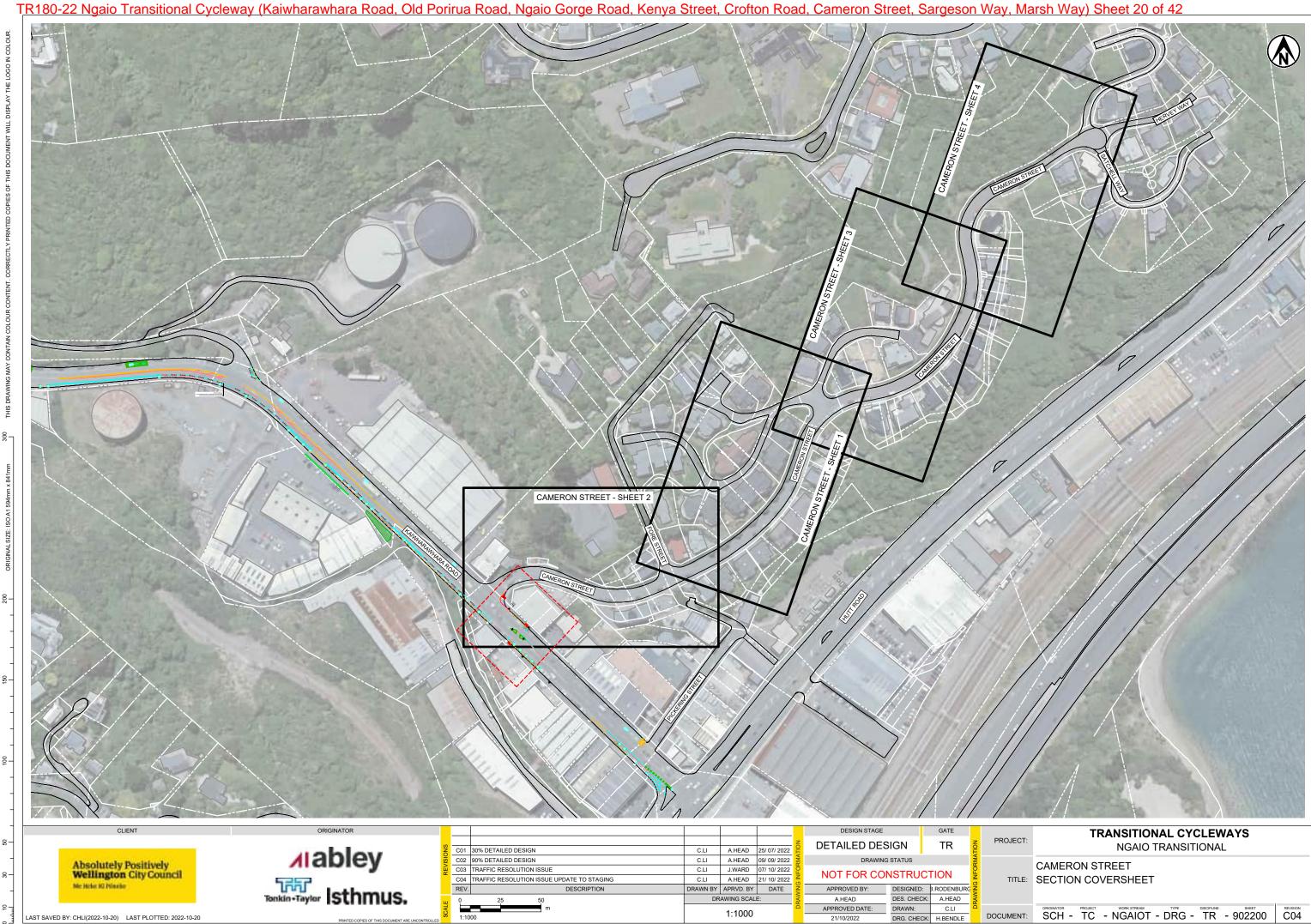
0-





TR180-22 Ngaio Transitional Cycleway (Kaiwharawhara Road, Old Porirua Road, Ngaio Gorge Road, Kenya Street, Crofton Road, Cameron Street, Sargeson Way, Marsh Way) Sheet 19 of 42

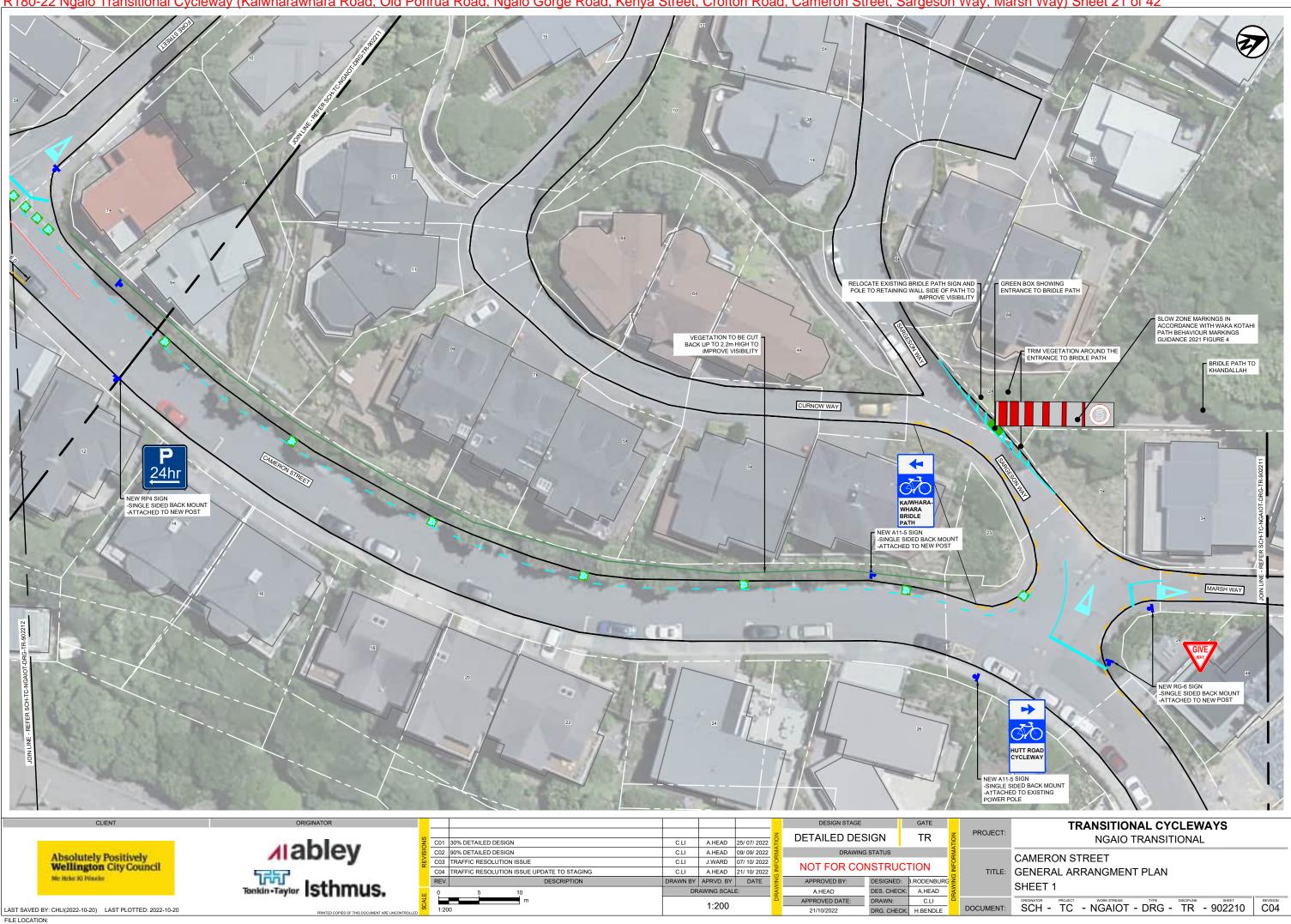
y, ivia	1311 Way Olicet 13 01 42
69	
2.5	SEPARATED CYCLEWAY
ę	TRAFFIC LANE
	TRAFFIC LANE
-	
	FLUSH MEDIAN REMOVED
- - - STA -	GE 1: MID 2023 REFER DRAWINGS 902110 TO 902114 THIS RETAINS PARKING ON THE WEST SIDE OF KAIWHARAWHARA ROAD FROM #1 TO #25 AND #53 TO #57 DURING OFF PEAK HOURS NO STOPPING ALONG THE WEST SIDE OF KAIWHARAWHARA ROAD BETWEEN 4pm AND 7pm GE 2: 2024 REFER DRAWINGS 902120 TO 902124 EXTEND HOURS OF THE TWO "CLEARWAY" SECTIONS ON THE WEST SIDE OF KAIWHARAWHARA ROAD TO 2PM TO 9PM GE 3: 2025 AS SHOWN ON THIS DRAWING INSTALL FULL-TIME CYCLEWAY FOR UPHILL CYCLISTS ON WEST SIDE OF KAIWHARAWHARA ROAD REMOVE ALL PARKING AND LOADING REMAINING ON THE WEST SIDE OF KAIWHARAWHARA ROAD REALLOCATE LANE WIDTH TO IMPROVE SAFETY FOR DOWNHILL CYCLISTS ADD PEDESTRIAN REFUGE ACROSS KAIWHARAWHARA ROAD SOUTH OF CAMERON STREET
ROJECT:	TRANSITIONAL CYCLEWAYS
TITLE:	KAIWHARAWHARA ROAD GENERAL ARRANGMENT PLAN - STAGE 3 SHEET 5



LAST SAVED BY: CHLI(2022-10-20)	LAST PLOTTED: 2022-10
EILE LOCATION.	



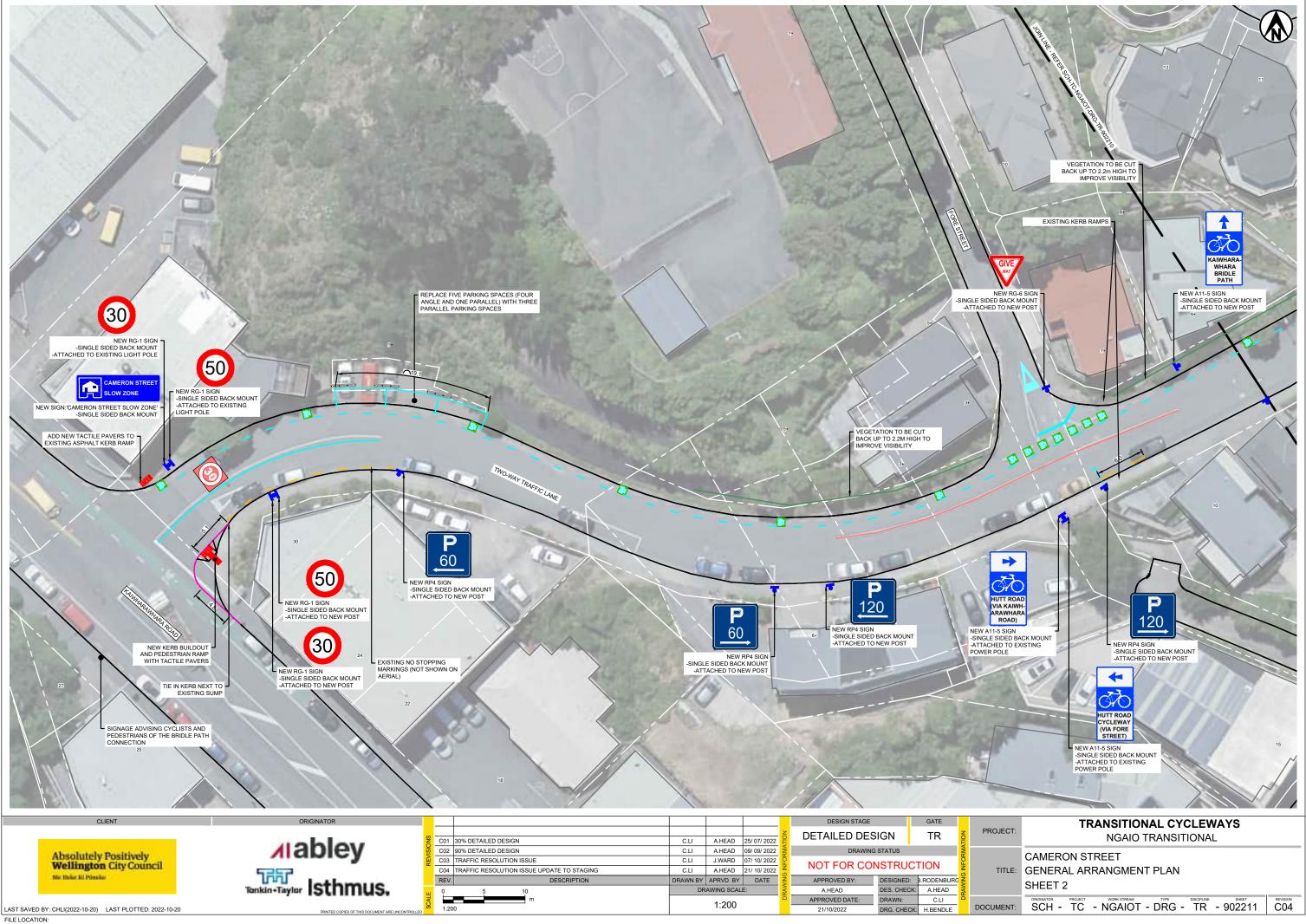
TR180-22 Ngaio Transitional Cycleway (Kaiwharawhara Road, Old Porirua Road, Ngaio Gorge Road, Kenya Street, Crofton Road, Cameron Street, Sargeson Way, Marsh Way) Sheet 21 of 42



。____



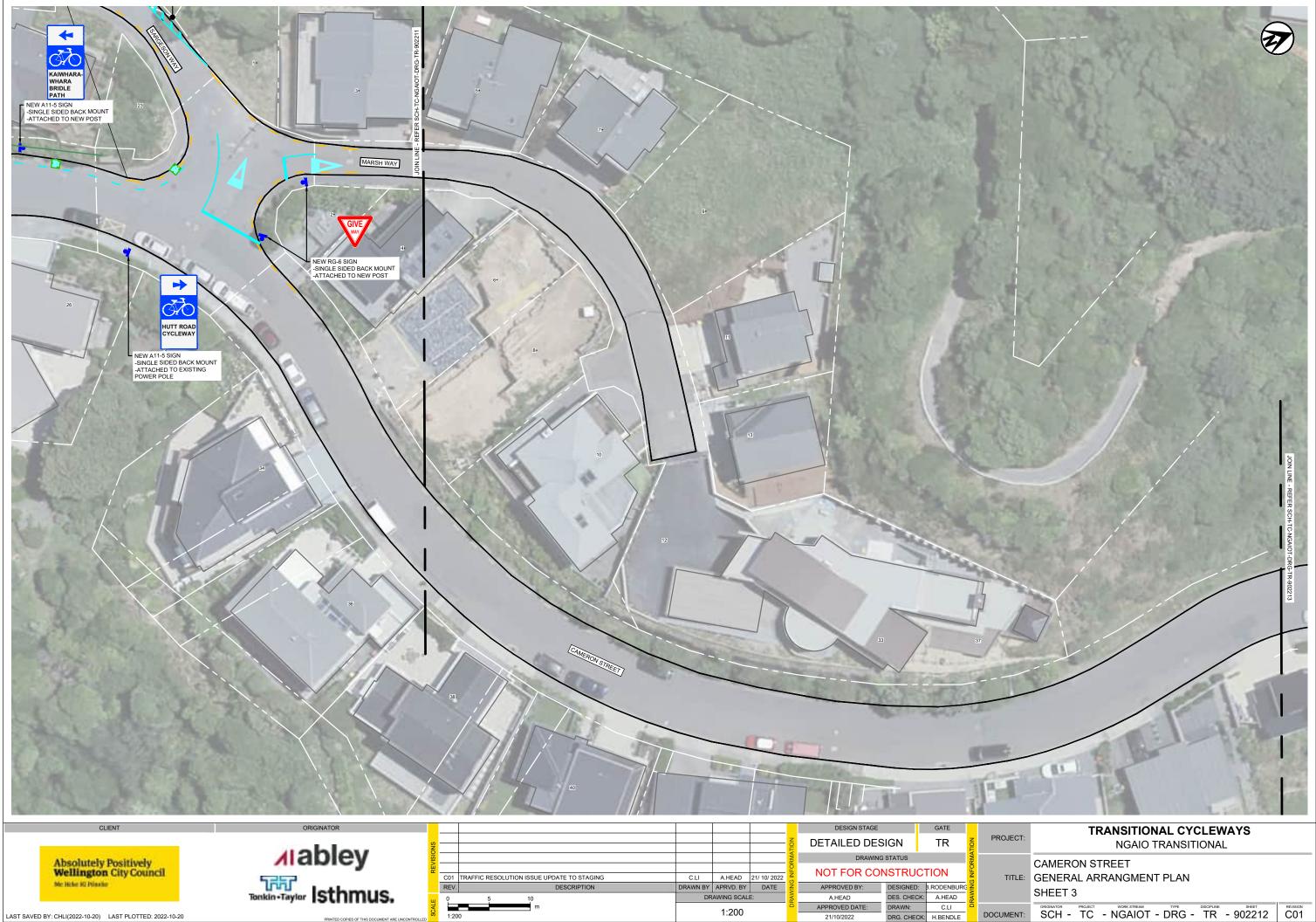
TR180-22 Ngaio Transitional Cycleway (Kaiwharawhara Road, Old Porirua Road, Ngaio Gorge Road, Kenya Street, Crofton Road, Cameron Street, Sargeson Way, Marsh Way) Sheet 22 of 42



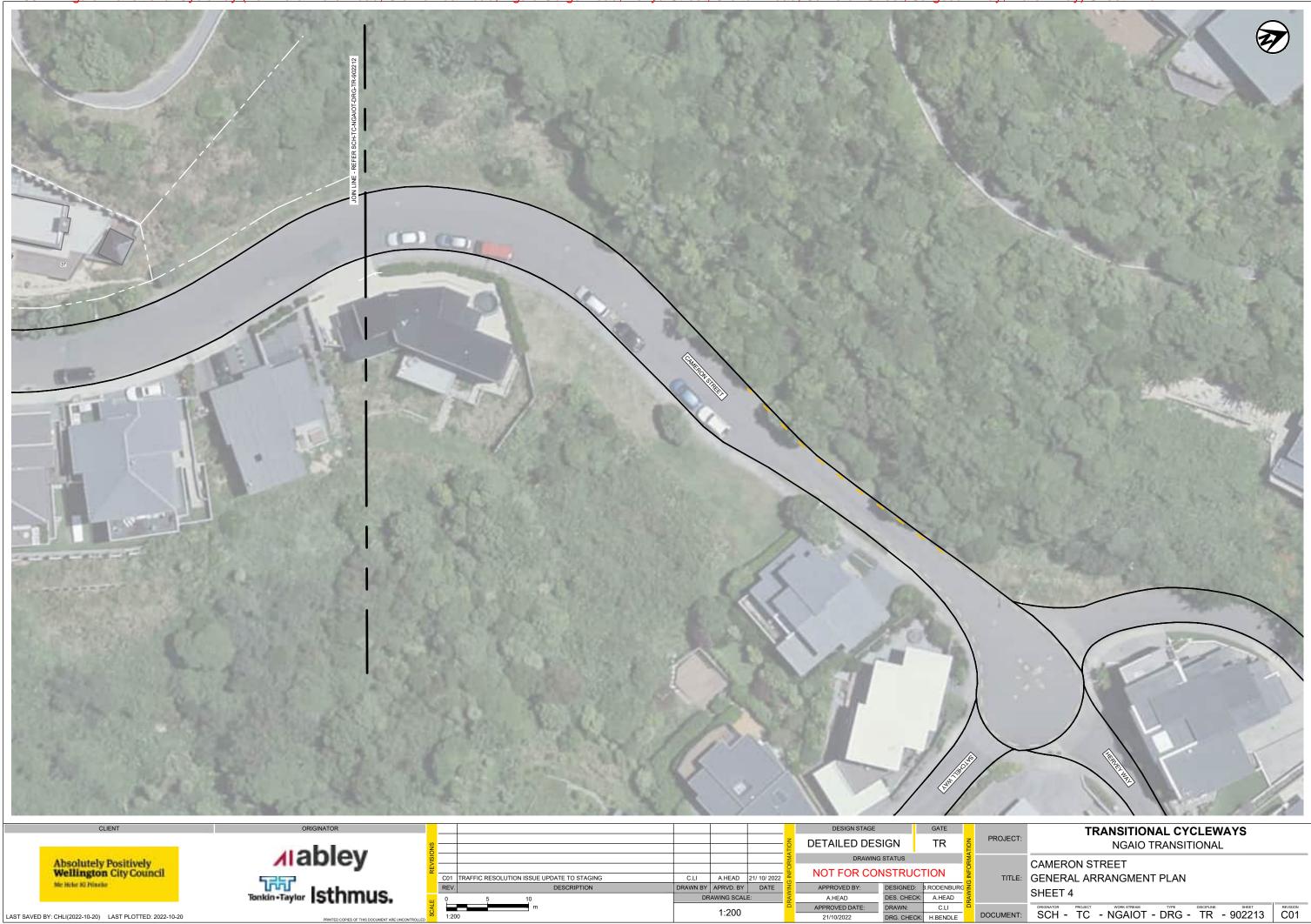
TR180-22 Ngaio Transitional Cycleway (Kaiwharawhara Road, Old Porirua Road, Ngaio Gorge Road, Kenya Street, Crofton Road, Cameron Street, Sargeson Way, Marsh Way) Sheet 23 of 42

9-

。]



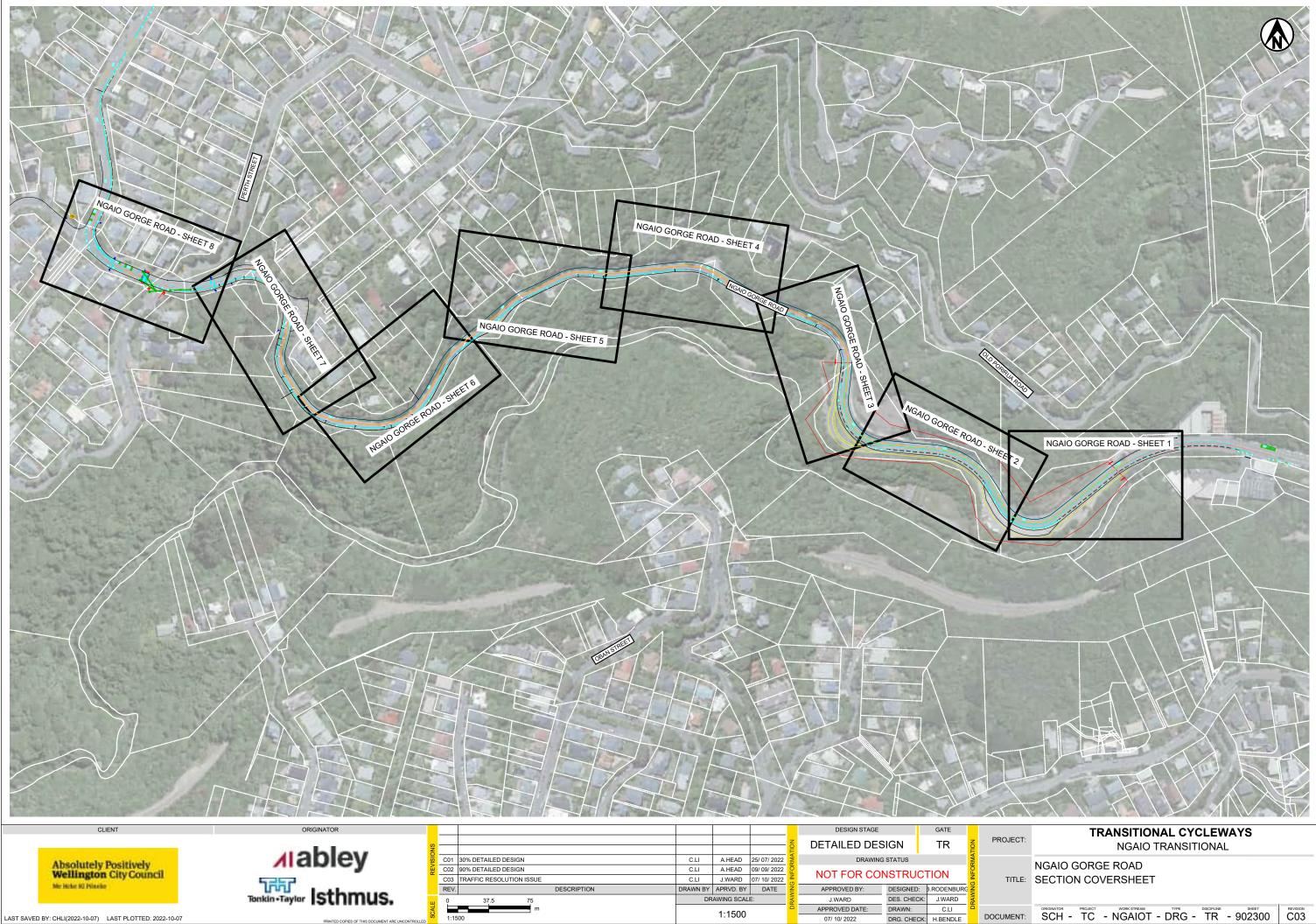




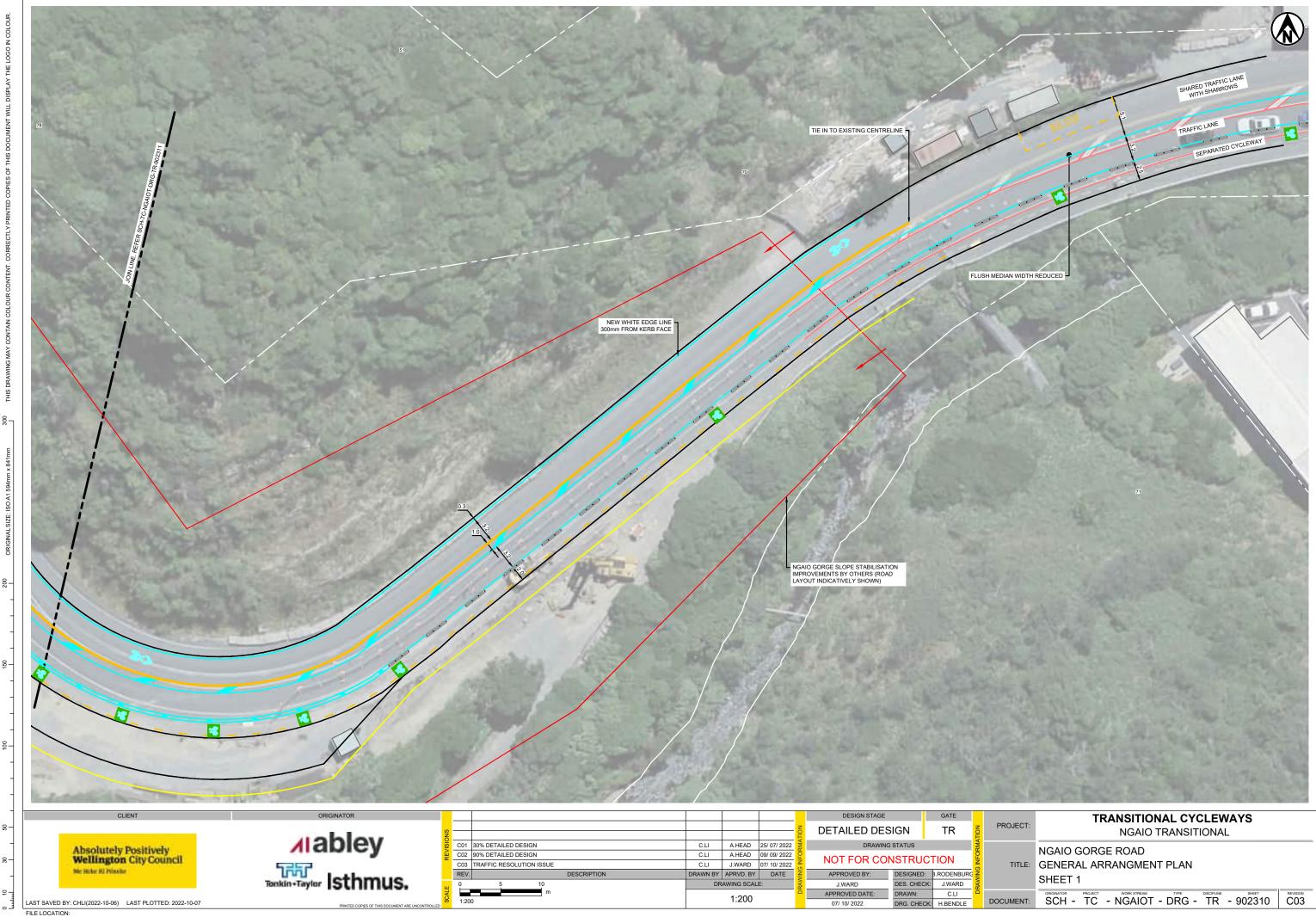
9-

。]



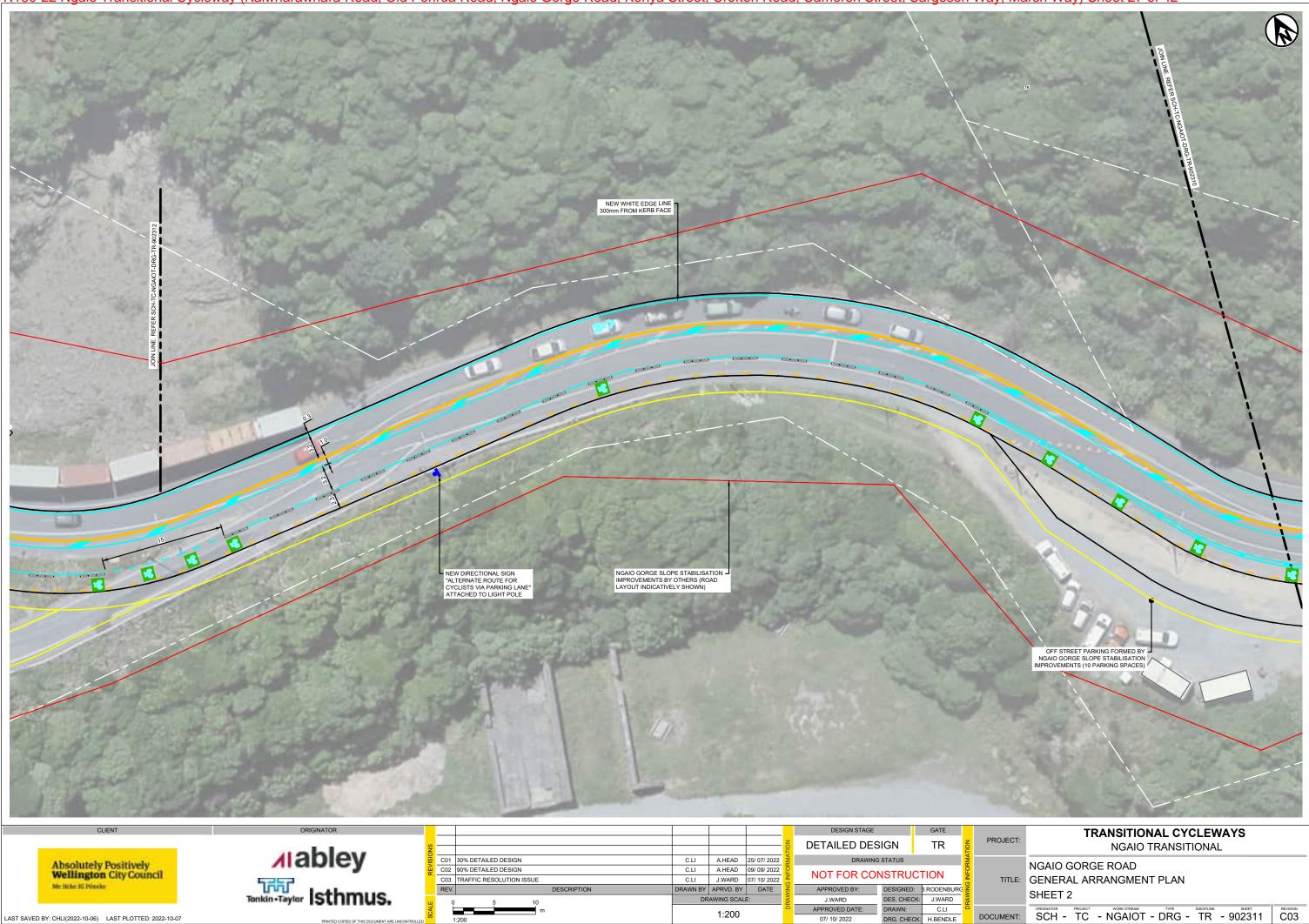


。____

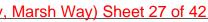


TR180-22 Ngaio Transitional Cycleway (Kaiwharawhara Road, Old Porirua Road, Ngaio Gorge Road, Kenya Street, Crofton Road, Cameron Street, Sargeson Way, Marsh Way) Sheet 26 of 42



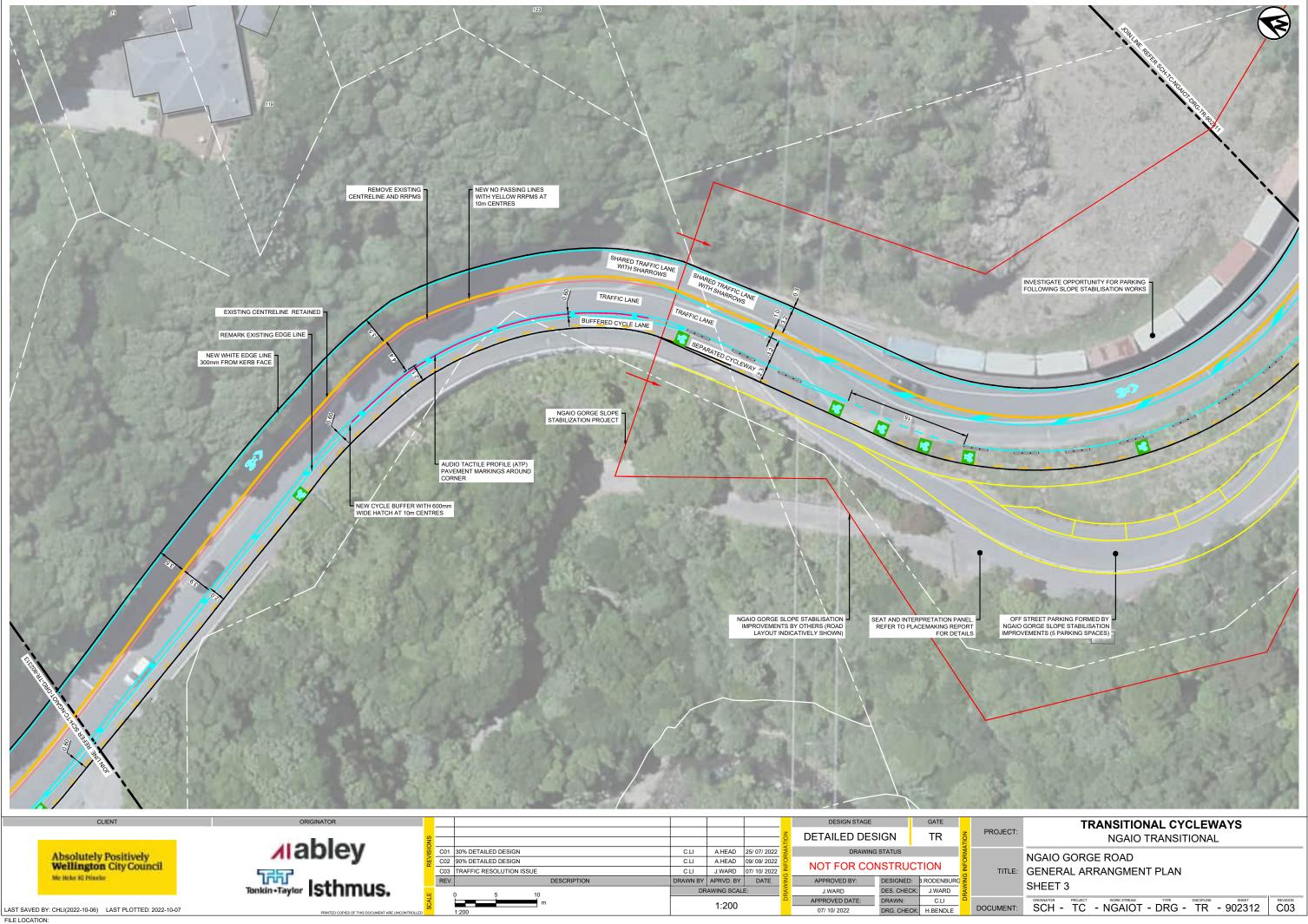


。____

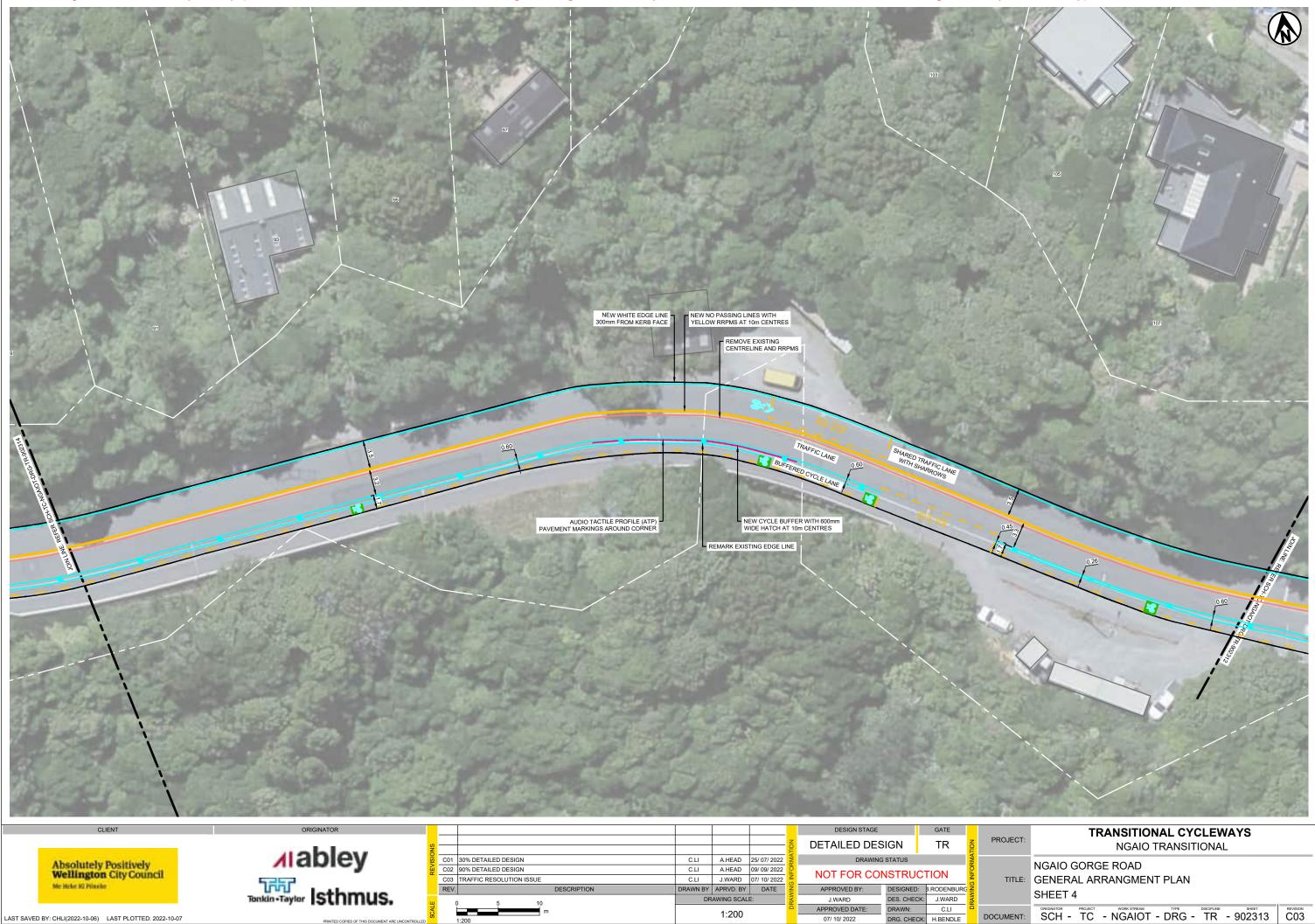


	JMENT:	SCH -	PROJECT TC	- NGAIOT	- DRG -	TR	- 902311	C03
--	--------	-------	---------------	----------	---------	----	----------	-----

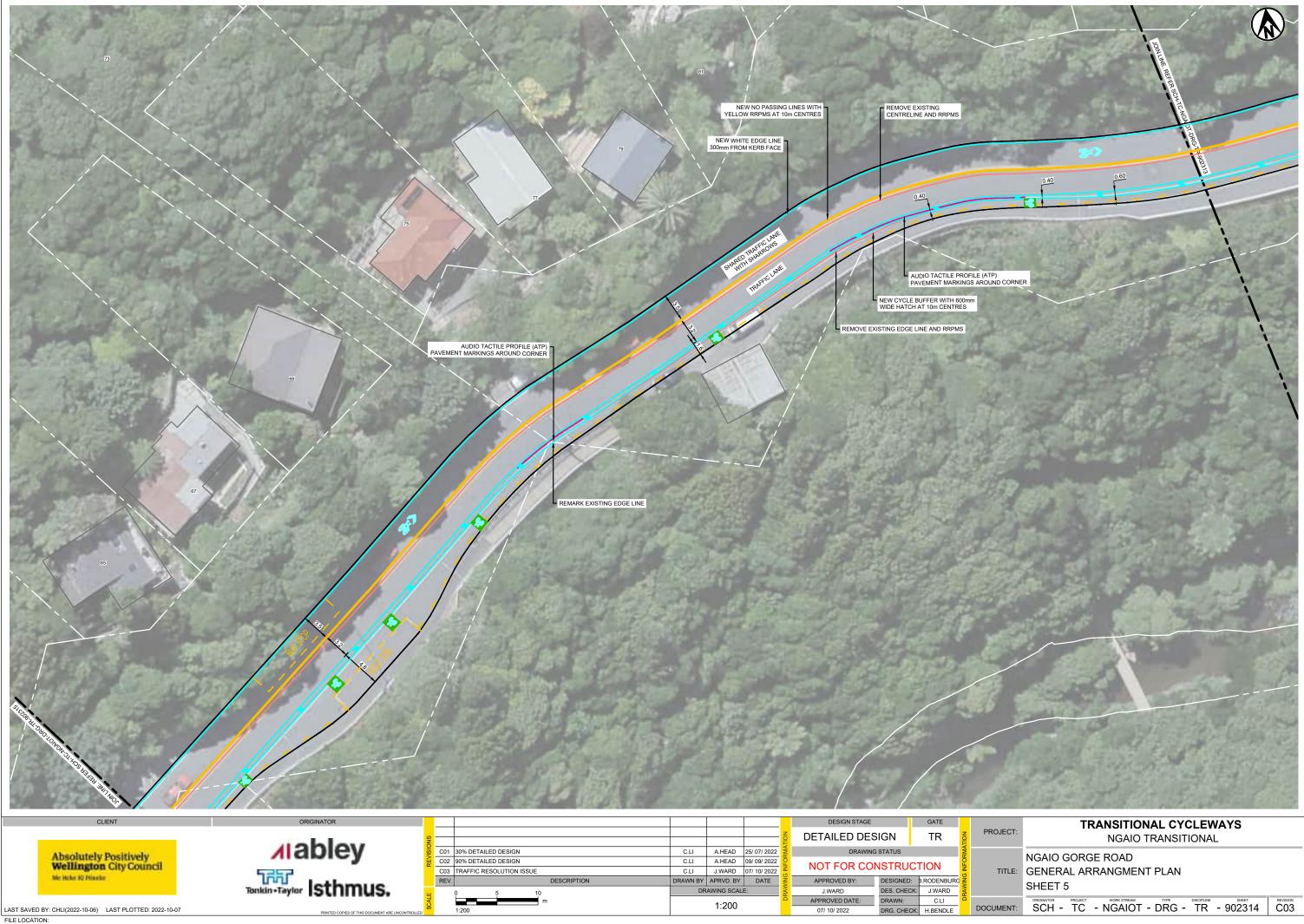
TR180-22 Ngaio Transitional Cycleway (Kaiwharawhara Road, Old Porirua Road, Ngaio Gorge Road, Kenya Street, Crofton Road, Cameron Street, Sargeson Way, Marsh Way) Sheet 28 of 42



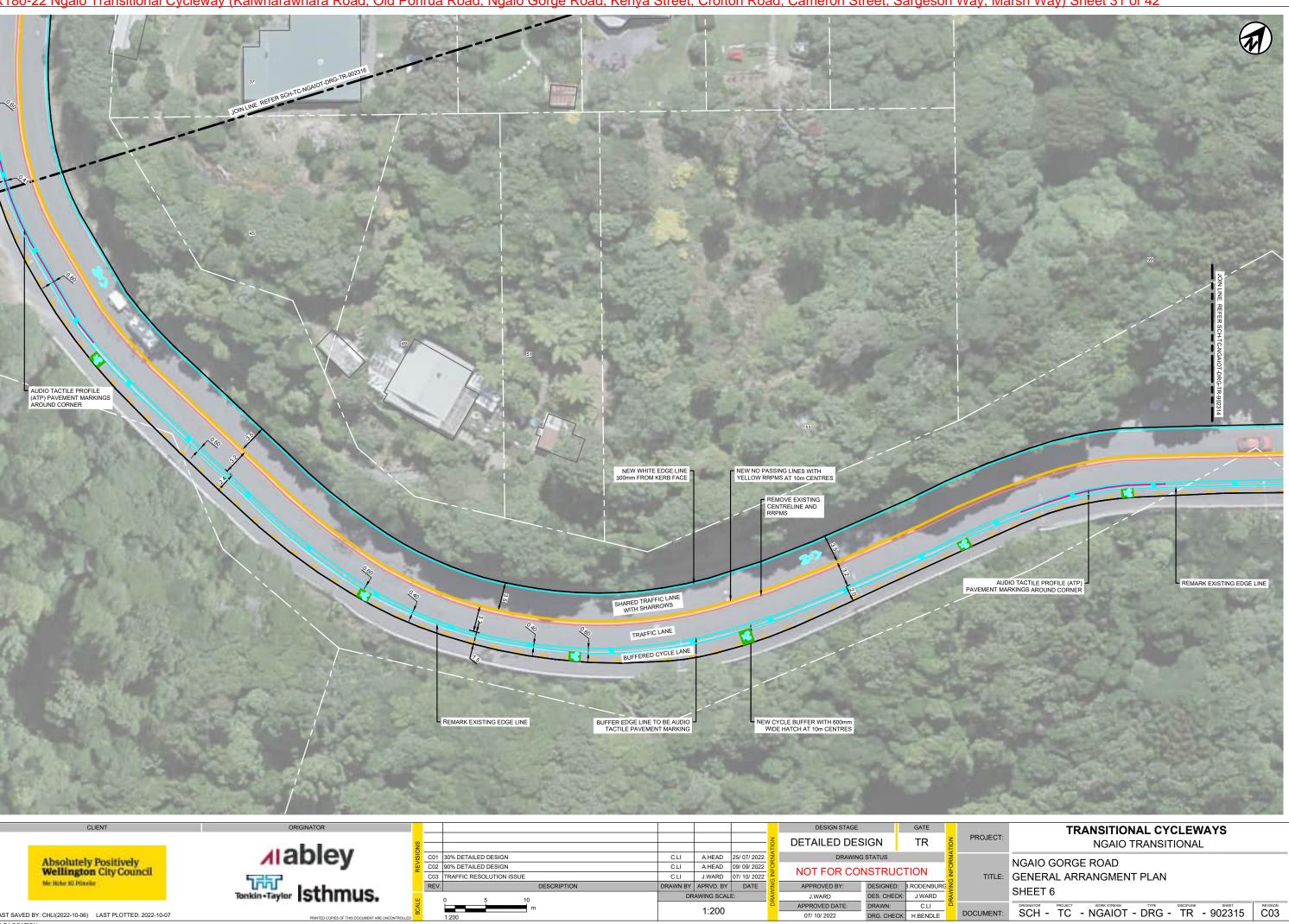








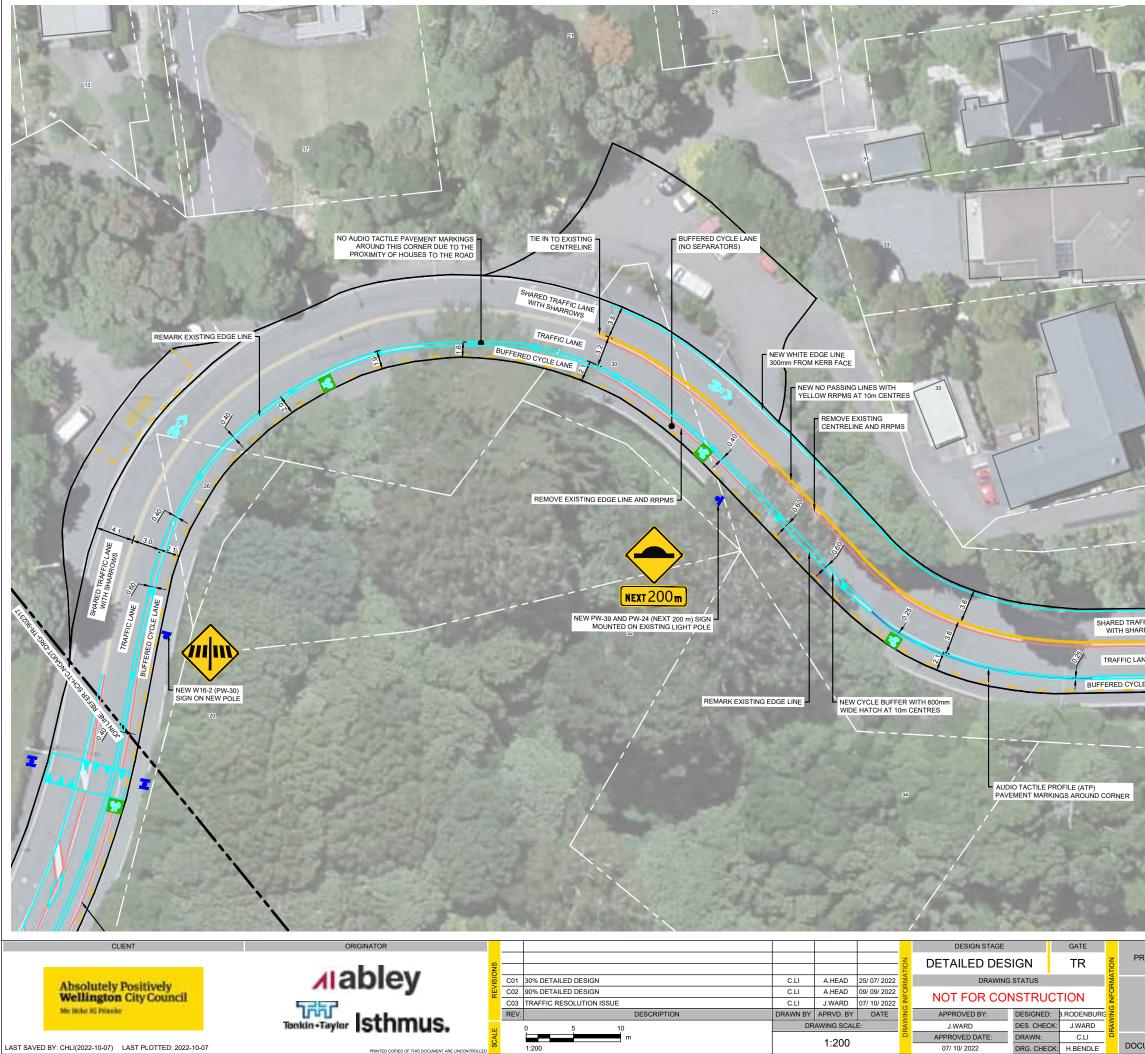




0

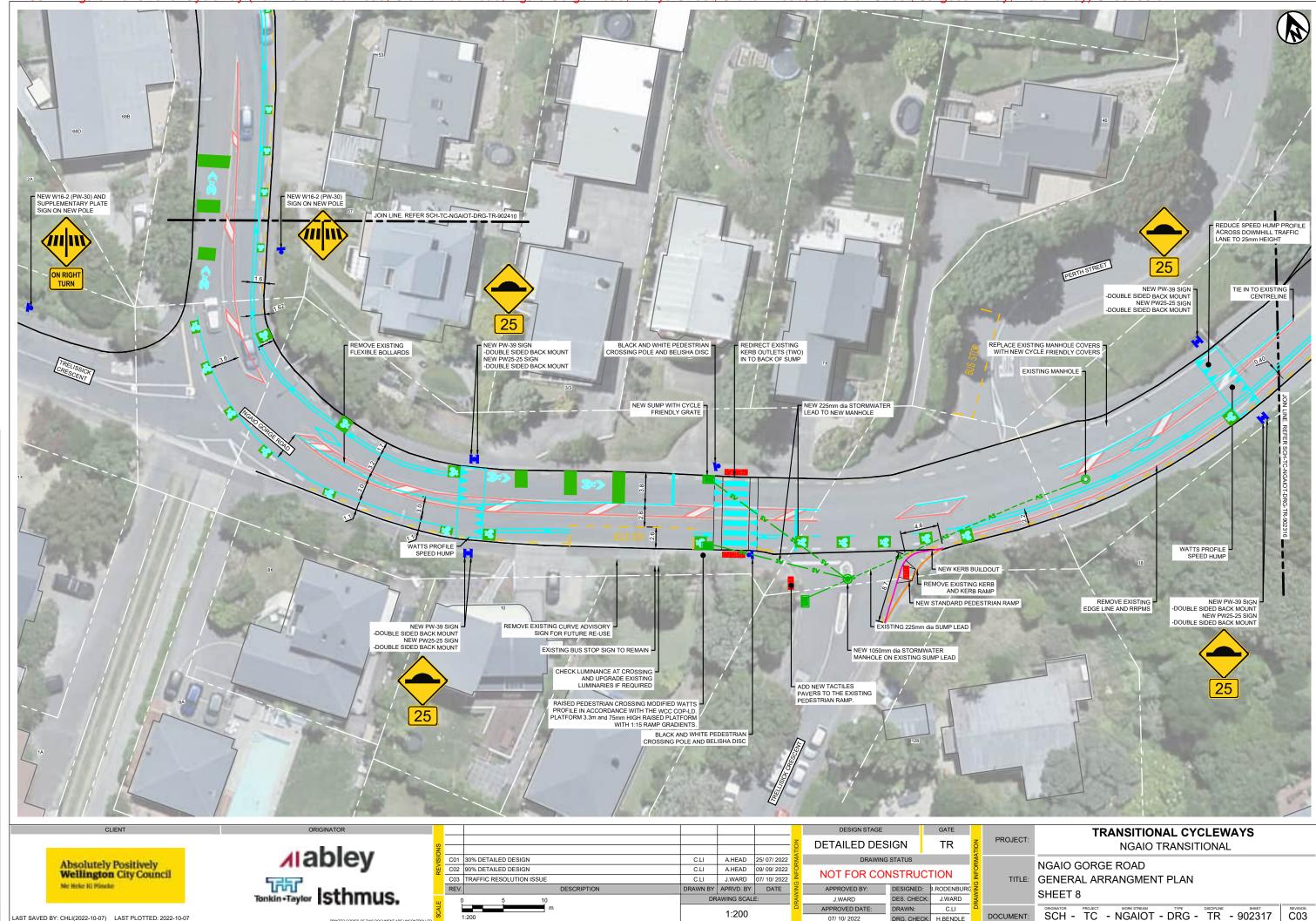
LAST SAVED BY: CHLI(2022-10-06) LAST PLOTTED: 2022-10-07 FILE LOCATION:





。]

FIC LANE ROWS	SI	and the second
IE	8	
LANE		1
		/-
	REMARK EXISTING EDGE LINE	1
		\backslash
		3
OJECT:	TRANSITIONAL CYCLEWAYS	9.0
00201.	NGAIO TRANSITIONAL NGAIO GORGE ROAD	
TITLE:	GENERAL ARRANGMENT PLAN SHEET 7	
JMENT:	ORGINATOR PROJECT WORK STREAM TYPE DISCIPLINE SHEET	C03



LAST SAVED BY: CHLI(2022-10-07)	LAST PLOTTED: 2022-10
FILE LOCATION:	

TR180-22 Ngaio Transitional Cycleway (Kaiwharawhara Road, Old Porirua Road, Ngaio Gorge Road, Kenya Street, Crofton Road, Cameron Street, Sargeson Way, Marsh Way) Sheet 33 of 42

DOCL

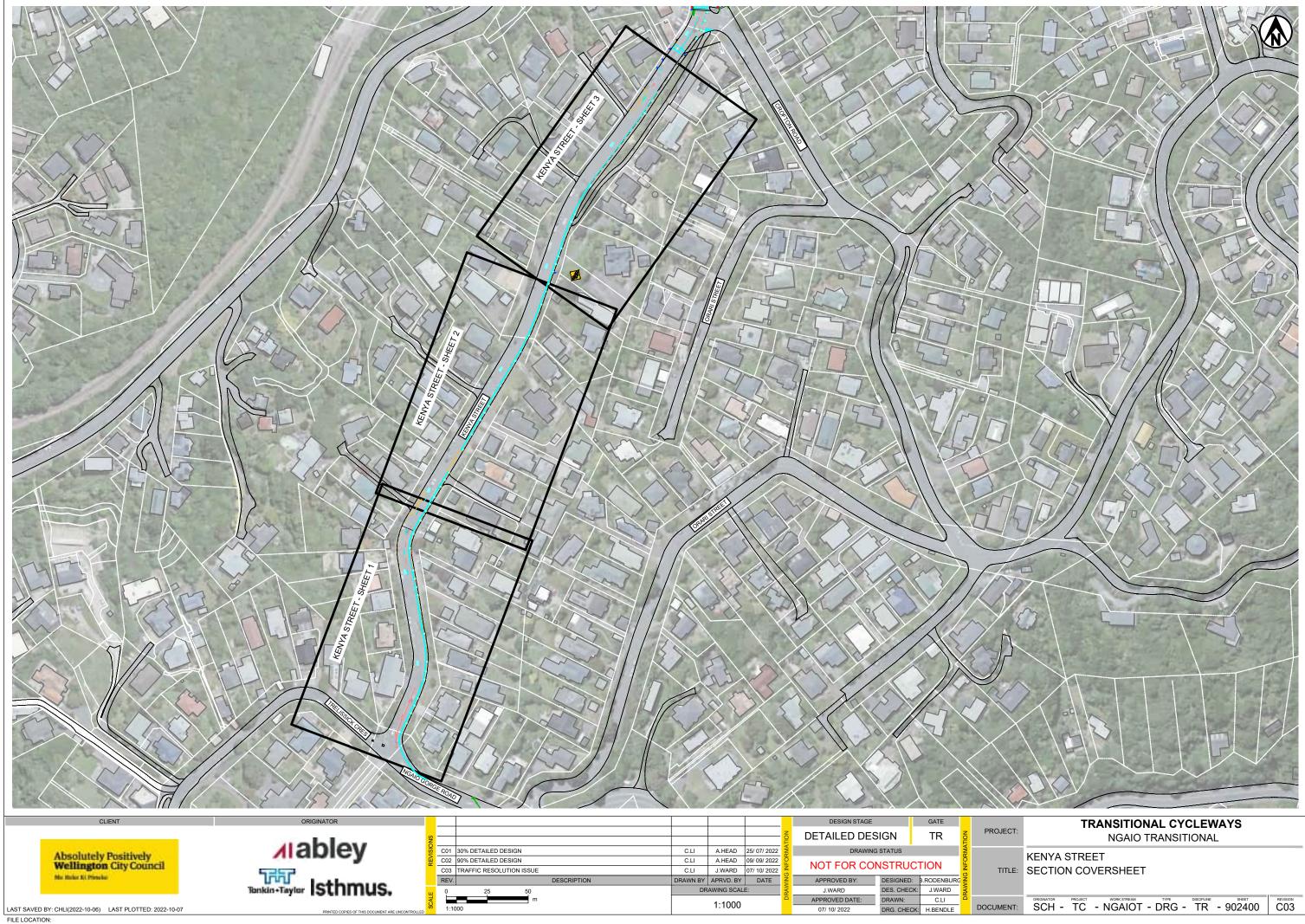
DRG. CHECK: H.BENDLE

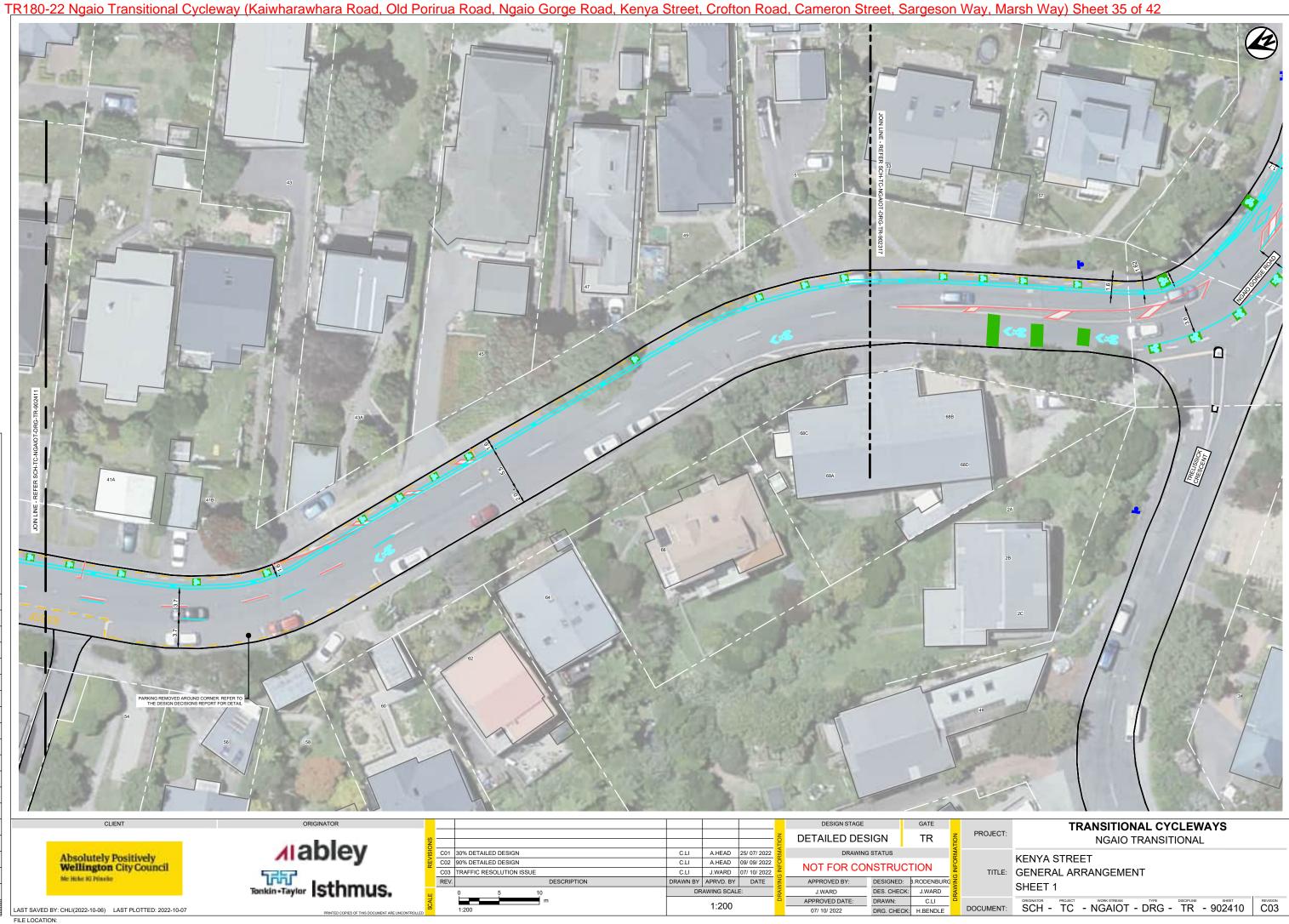
07/ 10/ 2022



9-

。_____





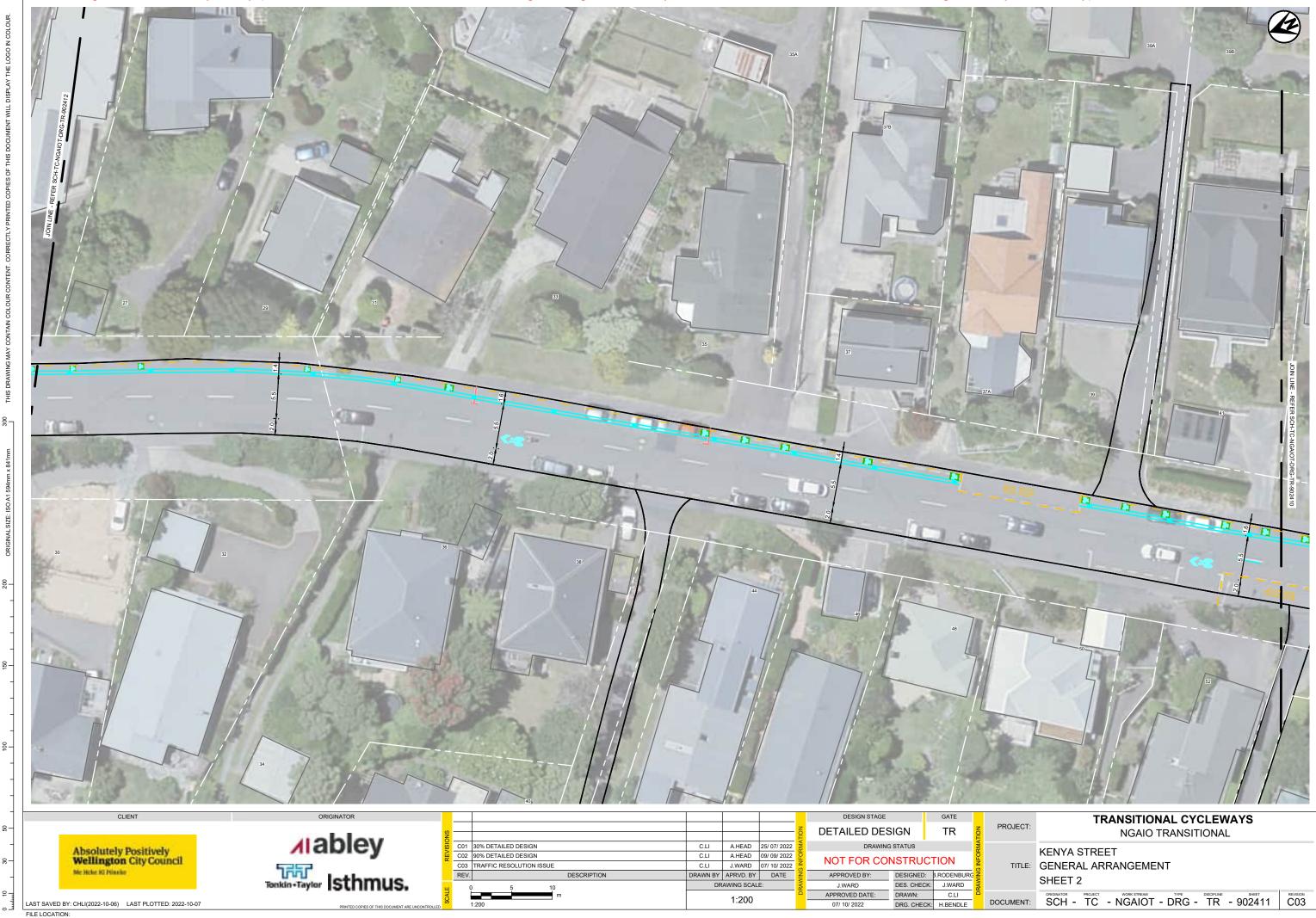
OGO IN COLOUF

8

9-

。]





COLOUR

OGO IN

DISPLAY

8

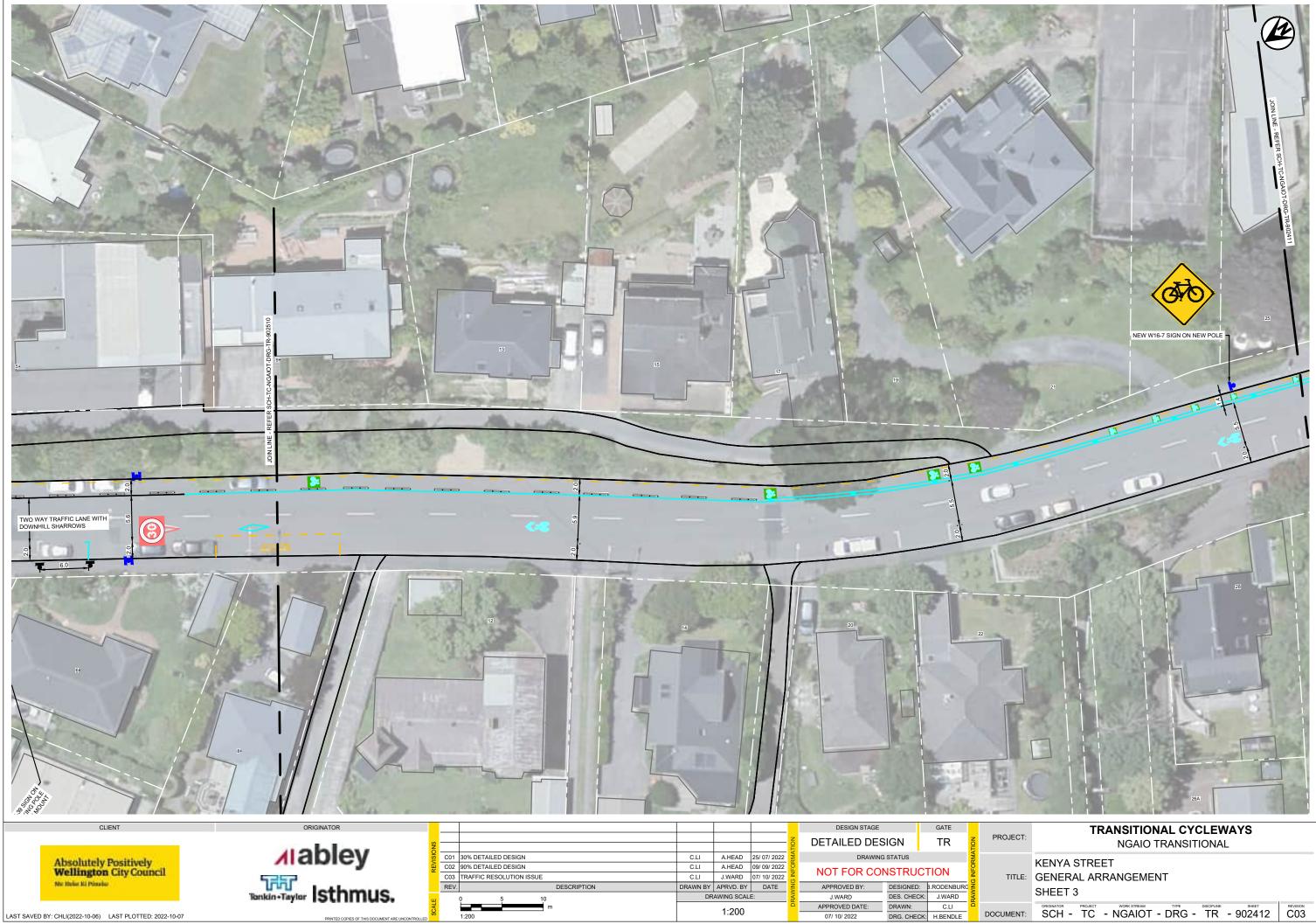
8

÷-



MENT: ORIGINATOR PROJECT WORK STREAM TYPE DISCIPLINE SHEET NEWSK	₀ 3
--	--------

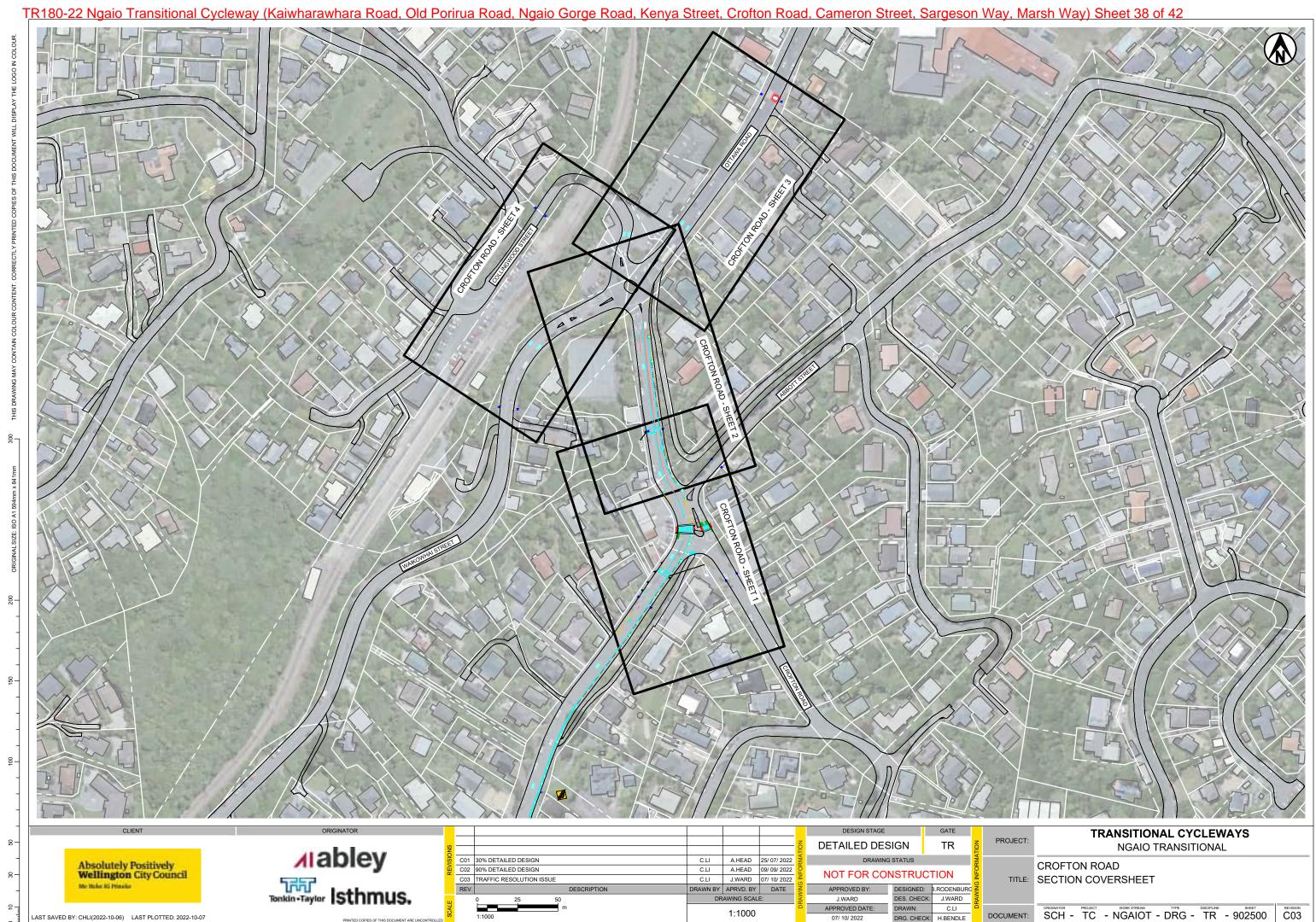
TR180-22 Ngaio Transitional Cycleway (Kaiwharawhara Road, Old Porirua Road, Ngaio Gorge Road, Kenya Street, Crofton Road, Cameron Street, Sargeson Way, Marsh Way) Sheet 37 of 42



9-

。]

CUMENT:	SCH -	PROJECT	- NGAIOT	- DRG -	DISCIPLINE TR	- 902412	C03	



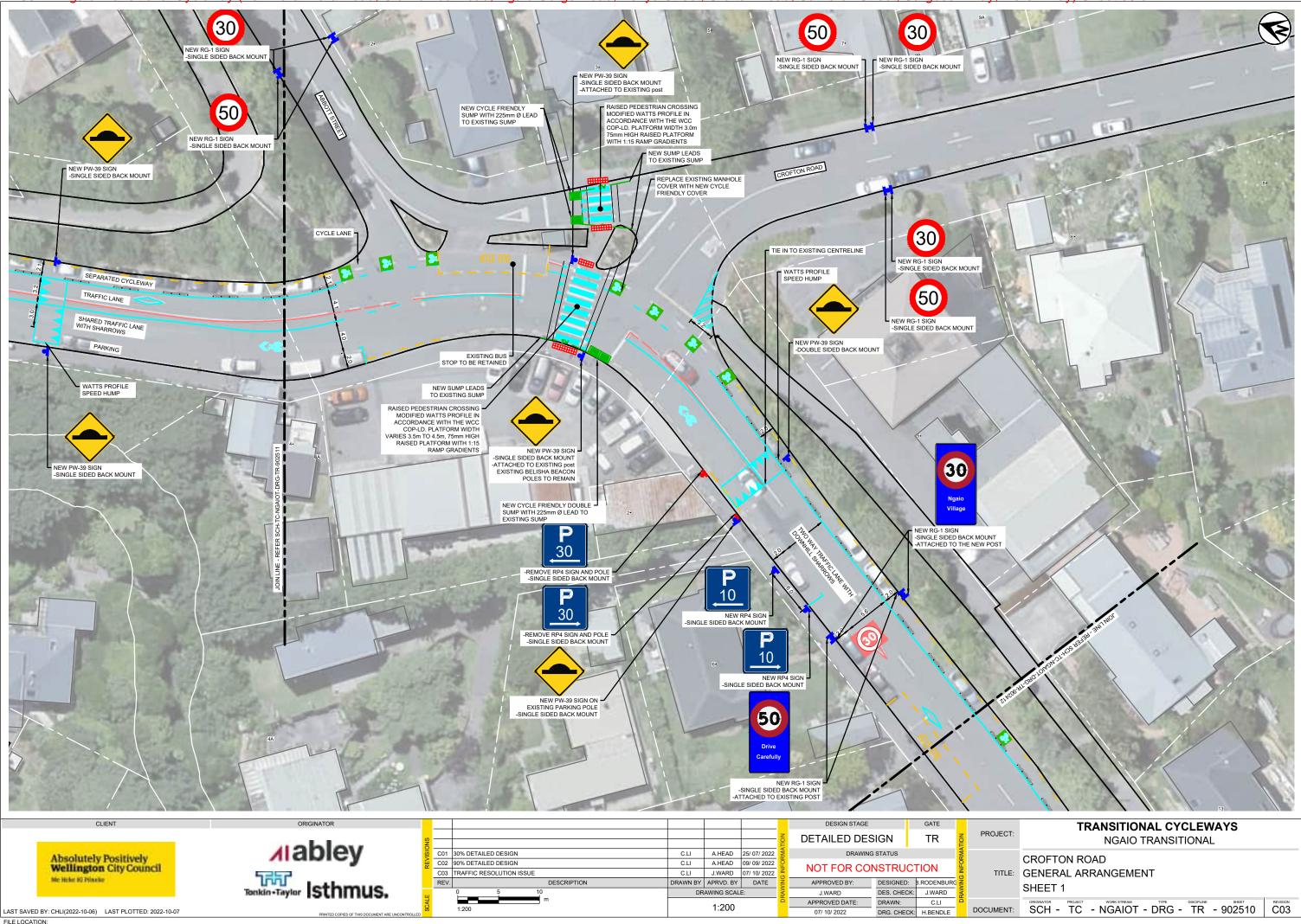
07/ 10/ 2022

DRG. CHECK: H.BENDLE

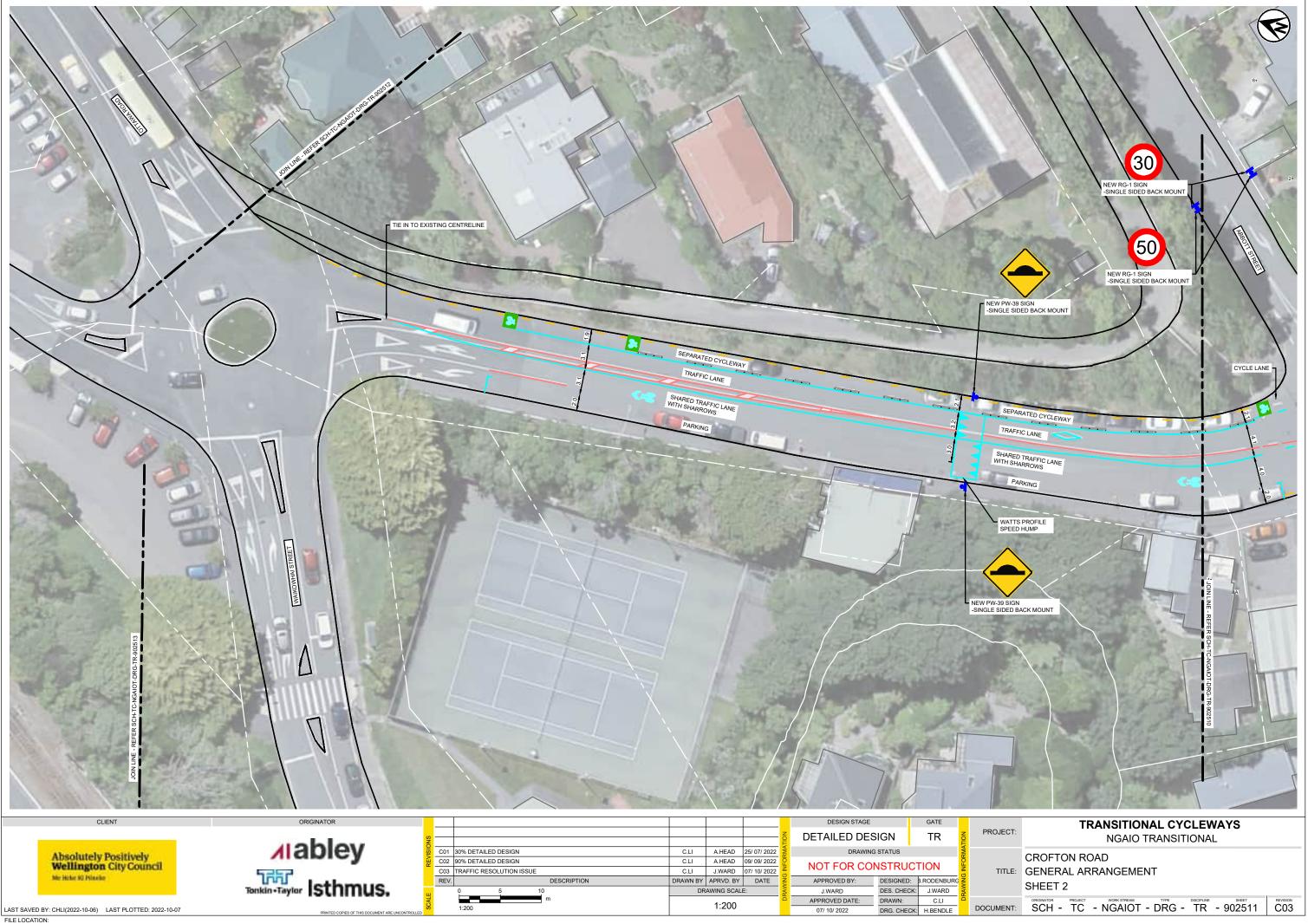
LAST SAVED BY: CHLI(2022-10-06) LAST PLOTTED: 2022-10-07 FILE LOCATION:

。]

TR180-22 Ngaio Transitional Cycleway (Kaiwharawhara Road, Old Porirua Road, Ngaio Gorge Road, Kenya Street, Crofton Road, Cameron Street, Sargeson Way, Marsh Way) Sheet 39 of 42



TR180-22 Ngaio Transitional Cycleway (Kaiwharawhara Road, Old Porirua Road, Ngaio Gorge Road, Kenya Street, Crofton Road, Cameron Street, Sargeson Way, Marsh Way) Sheet 40 of 42



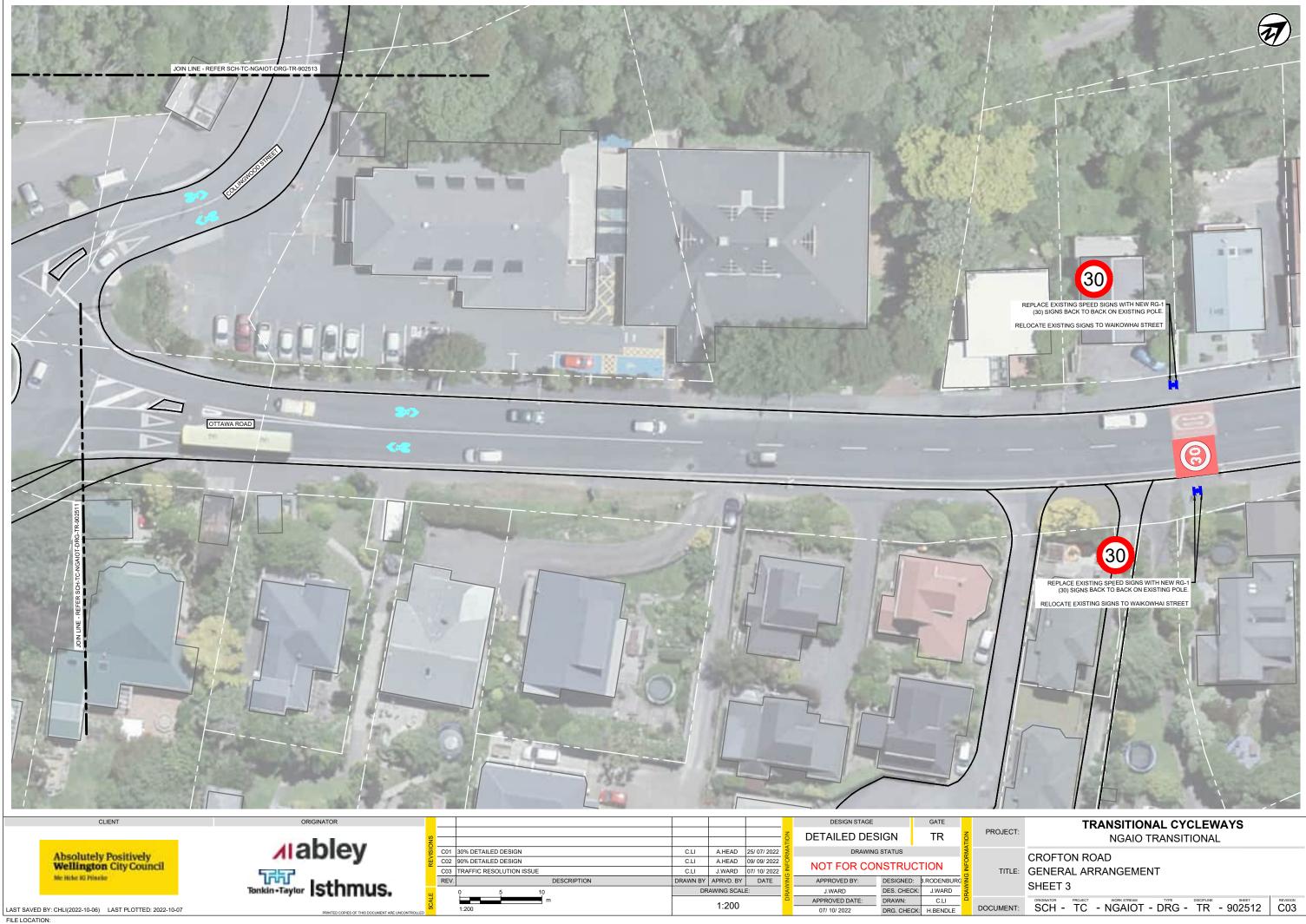
9-

。____



9-

<u>ا</u>ە



OGO IN

20

9-

。____

