This report gives an overview of the changes proposed on Evans Bay Parade between Cobham Drive to just north of Greta Point and details of the traffic-related decisions (resolutions) that will be required. You'll find more information about the proposal, including plans and artist's impressions, online at www.transportprojects.org.nz/evansbay.

#### Proposal:

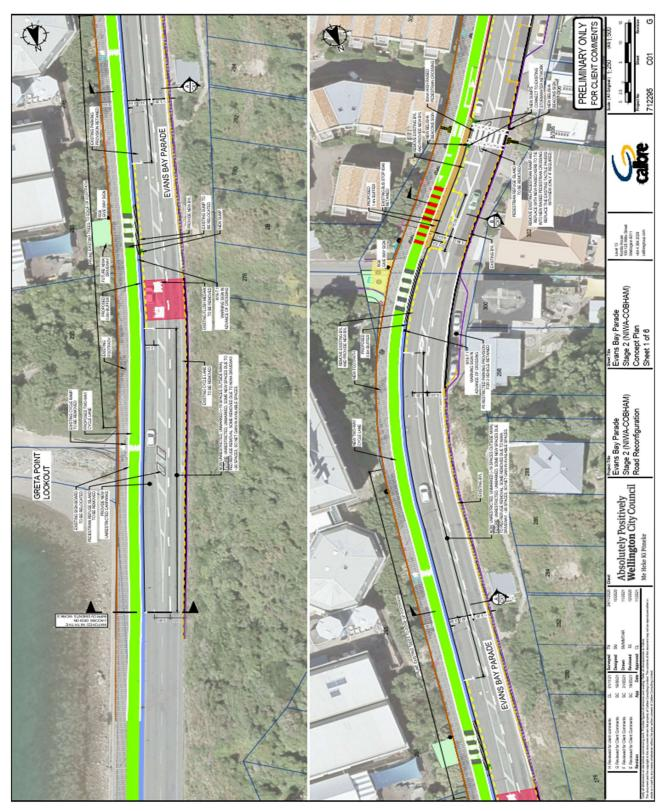
Reference	TR121-21 Evans Bay Parade, Wellington – Cycle Lanes; Bus stops; Give
	way/Stop; Pedestrian crossing; Time Limited parking; NSAAT
What we'd like to do	We propose to construct a two-way bike path and separate footpath along the western side of Evans Bay Parade, replacing the existing shared path. This project will result in changes to some areas that are currently used for on-street
	<ul> <li>parking, including:</li> <li>rearrangement of on-street parking – there will be new parking spaces available in some places, and many spaces removed in others.</li> <li>new timing restrictions in some areas</li> </ul>
	<ul> <li>removal of three bus stop pairs</li> </ul>
	<ul> <li>new pedestrian crossings</li> </ul>
	More information about the parking changes can be found in the Parking Management Plan.
Why we are proposing the change	This proposal is about completing Tahitai, the walking and bike connection from
	the east. Planning started about five years ago with drop-in sessions at the ASB
	sports centre, a community working group, community consultation, and a 2018
	Council decision and vision to develop this part of Te Aranui o Poneke/the Great
	Harbour Way with a seaward-side footpath and two-way bike path.
	With the climate emergency and the city's goal to be a net zero carbon capital by 2050, it's even more critical people of all ages and abilities can get about safely and sustainably. Developing a network of connected bike and walking routes is part of building a future where that's possible.
Location – where we propose to	217-517 Evans Bay Parade (from NIWA at Greta Point to the intersection with
make the change	Cobham Drive
Impact	To achieve a high quality and safe route for everyone moving through this area, we need to use the road space in a different way. In narrow areas, this will mean less, or very little, space for on-street parking. Reducing on-street parking provides:
	<ul> <li>space for a two-way bike path and dedicated footpath separated from motor vehicle traffic</li> </ul>
	<ul> <li>appropriate bus stop entry and exit tapers to allow buses to efficiently use bus stops without blocking vehicle movement on the road</li> </ul>
	<ul> <li>safe visibility entering and exiting driveways</li> </ul>
	<ul> <li>space for heavy vehicles and buses to travel in both directions without having to cross the centre line.</li> </ul>

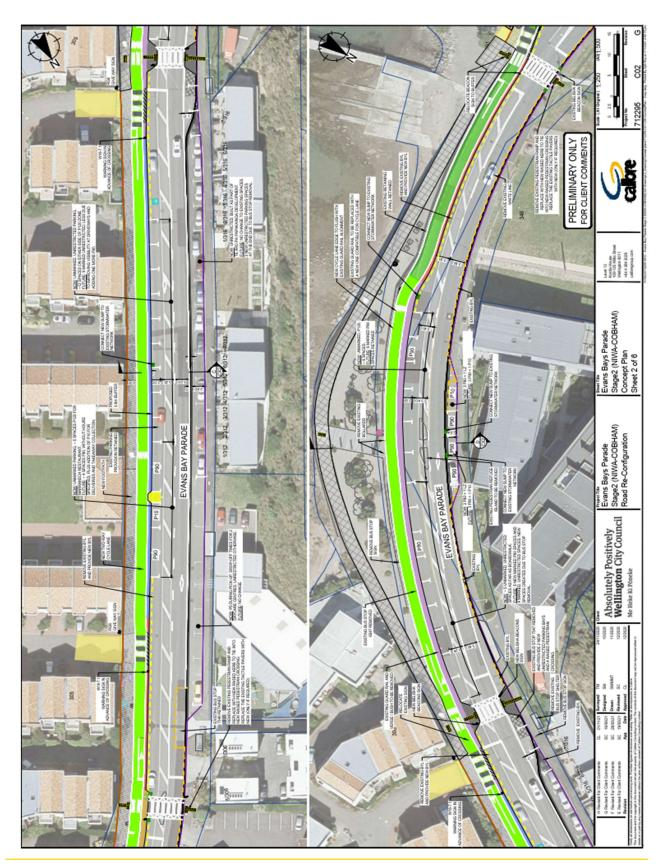
	The reallocation of road space will make things safer and create more space for people. However, the proposed changes will affect some people, particularly residents without off-street parking and people who drive to venues such as the Yacht Club, Sea Scouts hall and Hataitai Beach.
	There are approximately 292 on-street car parking spaces along Evans Bay Parade between NIWA and Cobham Drive. To improve the area and more fairly balance the needs of people who walk, bike, drive, and use the area in different ways, we propose to reduce the amount of parking by approximately <del>131</del> 112 spaces, reducing overall supply by <del>45</del> 38 percent. Parking removal is not evenly spread, with most of the parking loss occurring in the tightest section from Hataitai Beach to the public boat ramp on both sides of the road.
	There will be a slight increase in parking through Greta Point and around Cog Park. We also propose to make some changes to parking restrictions, including providing more short-term spaces for goods and services vehicles, and drop-offs and pick-ups, which will improve visitor access to business and recreation facilities.
	Pedestrians benefit from the separation from people on bikes and having additional safe places to cross the road.
	Bus users benefit from a more efficient bus service that does not stop as often, and from having more accessible bus stops.
How this relates to the parking policy	<ul> <li>Support shift in the type of transport used – facilitate a shift to using active (eg walking and cycling) and public transport through parking management and pricing, to move more people driving fewer vehicles.</li> <li>Support safe movement – facilitate the safe and efficient movement of people and goods by focusing on people moving along transport routes rather than people parking or storing stationary vehicles.</li> <li>Support business wellbeing – ensure parking management and pricing controls support economic activity in the central city, suburban centres and mobile trades and services. This is relevant for the changes we are proposing in the Greta Point area.</li> </ul>
Additional Information	<ul> <li>Average daily bus passenger number: 300-400 passengers per day</li> <li>Average daily traffic count: 11,000-14,000 vehicles, 4-6% heavy vehicles</li> <li>To view the legal description for this traffic resolution, an electronic copy of this report will be available on the Council's website from Tuesday 14 September 2021 at transportprojects.org.nz/evansbay_or you can call (04) 499 4444 and we will send one out to you.</li> </ul>
Feedback	The consultation period for concept designs of Stage 2 of the project (between Greta Point and Cobham Drive) ran from 14 September to 14 October 2021. Due to Covid restrictions, the consultation period was delayed by a week and two planned drop-in sessions had to be cancelled. Instead, the Council hosted two online webinars, which attracted over 80 participants.

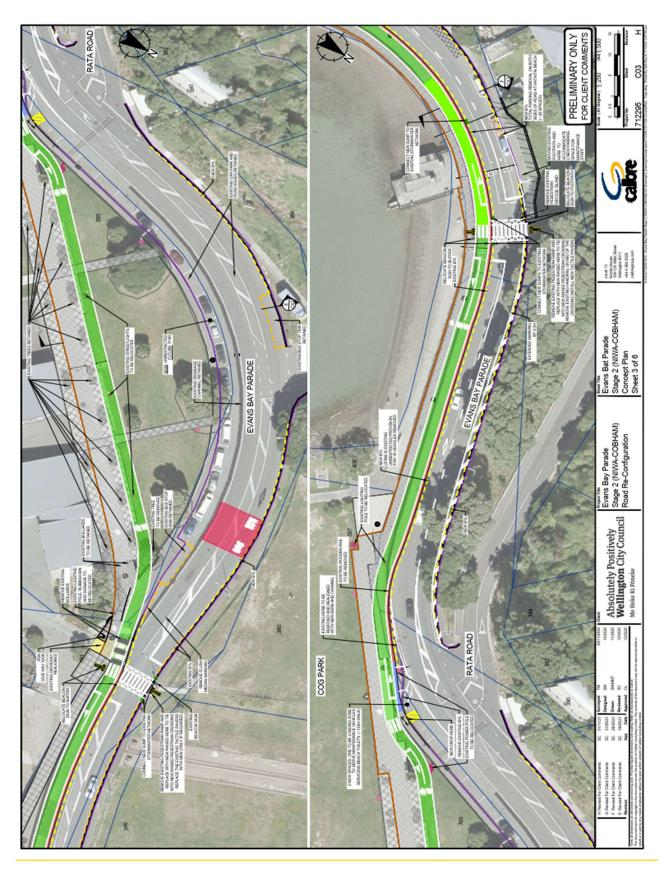
	A total of 1,032 responses were received. 63% of submissions support or
	strongly support the proposals. 33% oppose or strongly oppose. 22 of the
	submissions were on behalf of an organisation.
	The key theme of the opposition was the removal of on-street car parking, particularly adjacent to Hataitai beach, the boat sheds and the Evans Bay Yacht and Motor Boat Club. Those that undertake water-based recreational activities were most likely to oppose the project.
	There was also a significant number of constructive comments on what could be changed to improve the designs. Some of these have been taken on board and will be considered in more detail during the detailed design stage of the project.
	Officers propose the following changes in response to public feedback
	• An extra 13 on-street car parking spaces being reinstated due to minor space reallocation through minor traffic lane and/or bike path narrowing
	<ul> <li>Two adjacent to the boat sheds on east side of road</li> <li>Four opposite boat sheds on west side of road</li> </ul>
	• Two opposite Yacht Club on west side of road
	• Two opposite public boat ramp on west side of road
	• Three opposite southern end of marina on west side of road
	<ul> <li>An extra two on-street car parking spaces opposite Hataitai beach created by building into the reserve, proposed to be P15 to facilitate drop-off and pick-up</li> </ul>
	• Optimisation of the space available at the public boat ramp to provide more parking for recreational visitors to the area, particularly for water-based activities.
	<ul> <li>Relocation of pedestrian crossing near to Greta Point Café to a location further north, resulting in four additional car parking spaces</li> </ul>
	<ul> <li>Conversion of one on-street car parks to provide an additional mobility parking spaces at Greta Point (P90)</li> </ul>
	These changes are reflected in the Traffic Resolution below.
Next Steps	<ol> <li>Feedback collated by Friday, 12 November 2021.</li> <li>The proposal will go to the Pūroro Āmua / Planning and Environment Committee on Wednesday, 24 November 2021.</li> <li>If approved, the proposal will proceed to detailed design, which will take</li> </ol>
	9-12 months.

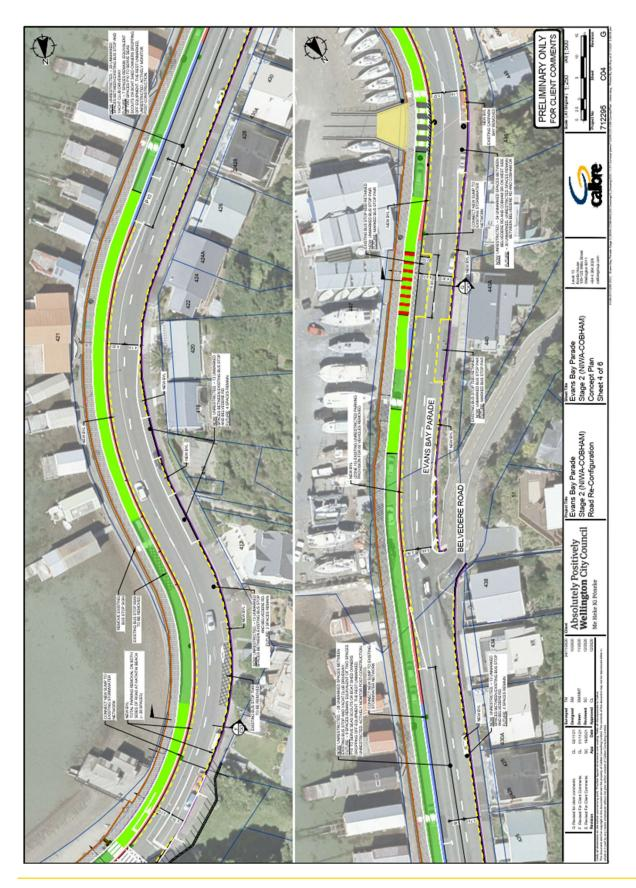
Absolutely Positively Wellington City Council Me Heke Ki Pöneke

Traffic Resolution Plan: TR121-21 Evans Bay Parade, Wellington – Cycle lanes; Bus stops; Give way/Stop; Pedestrian crossing; Time Limited parking; NSAAT

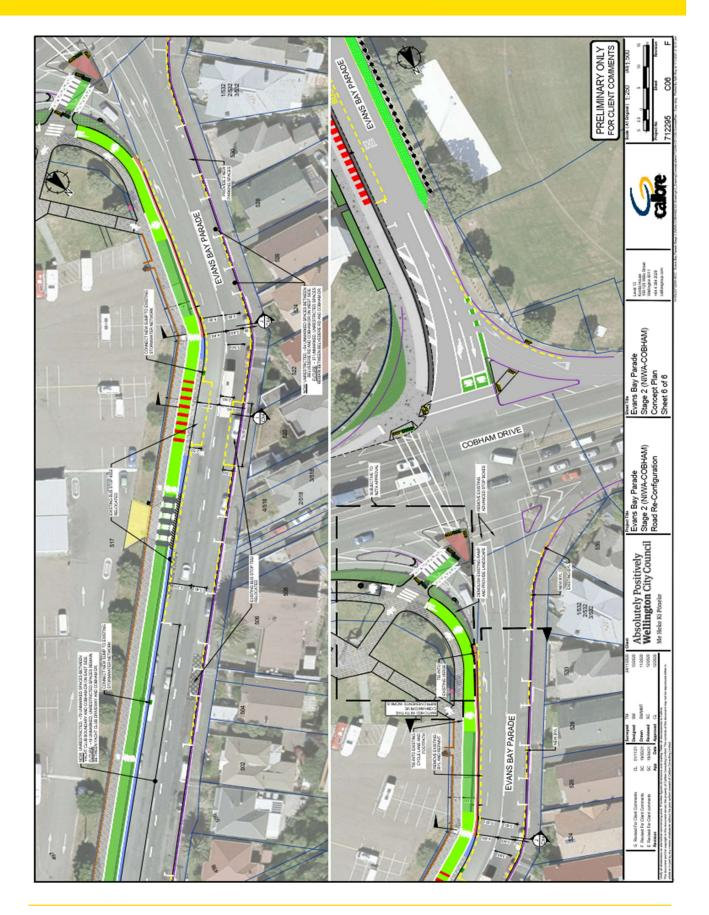












#### Legal Description:

Red text indicates a change or an addition from the traffic resolution that went out for consultation.

Strikethrough text indicates where a proposed change has been removed from the traffic resolution that went out for consultation.

Column One	Column Two	Column Three
Evans Bay	<del>P90, Monday to</del>	West side, commencing 252.5 metres north
<del>Parade</del>	<del>Sunday, 8am - 6pm</del>	of its intersection with Rata Road (Grid
		Coordinates x=1750712.59m,
		<del>y=5425815.80m), and extending in a</del>
		northerly direction following the western
		kerb line for 6.0 metres.
<del>Evans Bay</del>	<del>P10, Monday to</del>	West side, commencing 247.1 metres north
<del>Parade</del>	<del>Sunday, 8am - 6pm</del>	of its intersection with Rata Road (Grid
	Loading zone	Coordinates x=1750703.99m,
		<del>y=5425789.89m), and extending in a</del>
		northerly direction following the western
		kerb line for 5.5 meters.
Evans Bay	P10, At all times.	West side, commencing 128.4 South of its
Parade	Authorised vehicles	intersection with Rata Road (Grid
	exempt	Coordinates x=1750712.59m,
		y=5425815.80m), and extending in a
		southerly direction following the western
		kerb line for 12.2 metres.
Evans Bay	P10, Monday to	East side, commencing 282 metres south of
Parade	Sunday, 8am - 6pm	its intersection with Rata Road (Grid
		Coordinates x=1750722.82m,
		y=5425794.99m), and extending in a
		southerly direction following the eastern
		kerb line for 11.4 meters.
Evans Bay	P180, Monday to	East side, commencing 9.4 metres south of
Parade	Sunday, 8am - 6pm	its intersection with Rata Road (Grid
		Coordinates x=1750722.82m,
		y=5425794.99m), and extending in a
		southerly direction following the eastern
		kerb line for 12.0 <del>6.0</del> meters.
<del>Evans Bay Parade</del>	<del>P10, Monday to</del>	East side, commencing 3.4 metres south of
	<del>Sunday, 8am – 6pm</del>	its intersection with Rata Road (Grid Co-
		ordinates x=1750722.82m,
		<del>y=5425974.99m), and extending in a</del>
		southerly direction following the eastern
		kerb line for 6 metres.

Add to Schedule A (Time Limited) of the Traffic Restrictions Schedule

Evans Bay	P180, Monday to	East side, commencing 3.4 metres south of
Parade	Sunday, 8am - 6pm	its intersection with Rata Road (Grid
	Mobility Parking	Coordinates x=1750722.82m,
		y=5425794.99m), and extending in a
		southerly direction following the eastern
		kerb line for 6 meters.
Evans Bay	P180, Monday to	East side, commencing 6 metres north of
Parade	Sunday, 8am - 6pm	its intersection with Rata Road (Grid
		Coordinates x=1750722.82m,
		y=5425794.99m), and extending in a
		northerly direction following the eastern
		kerb line for 109.5 metres.
Evans Bay	P90, Monday to	East side, commencing 213 metres north of
, Parade	Sunday, 8am - 6pm	its intersection with Rata Road (Grid
		Coordinates x=1750722.82m,
		y=5425794.99m), and extending in a
		northerly direction following the eastern
		kerb line for 65.8 <del>24.0</del> meters.
Evans Bay	P90, Monday to	East side, commencing 302.5 metres north
Parade	Sunday, 8am - 6pm	of its intersection with Rata Road (Grid
<i>i uluuc</i>	Mobility parking	Coordinates x=1750722.82m,
		y=5425794.99m), and extending in a
		northerly direction following the eastern
Fuene Beu	DOO Manday to	kerb line for 6.0 meters.
<del>Evans Bay</del> <del>Parade</del>	<del>P90, Monday to</del>	East side, commencing 262 metres north of
Paraae	<del>Sunday, 8am - 6pm</del>	its intersection with Rata Road (Grid
		Coordinates x=1750722.82m,
		<del>y=5425794.99m), and extending in a</del>
		northerly direction following the eastern
		kerb line for 55.1 meters.
Evans Bay	P90, Monday to	East side, commencing 412 metres north of
Parade	Sunday, 8am - 6pm	its intersection with Rata Road (Grid
Parade	Sunday, 8am - 6pm	Coordinates x=1750722.82m,
Parade	Sunday, 8am - 6pm	Coordinates x=1750722.82m, y=5425794.99m), and extending in a
Parade	Sunday, 8am - 6pm	Coordinates x=1750722.82m, y=5425794.99m), and extending in a northerly direction following the eastern
		Coordinates x=1750722.82m, y=5425794.99m), and extending in a northerly direction following the eastern kerb line for 12.0 <del>27.5</del> metres.
Parade Evans Bay	P10, Monday to	Coordinates x=1750722.82m, y=5425794.99m), and extending in a northerly direction following the eastern kerb line for 12.0 <del>27.5</del> metres. East side, commencing 426.8 metres north
		Coordinates x=1750722.82m, y=5425794.99m), and extending in a northerly direction following the eastern kerb line for 12.0 <del>27.5</del> metres.
Evans Bay	P10, Monday to	Coordinates x=1750722.82m, y=5425794.99m), and extending in a northerly direction following the eastern kerb line for 12.0 <del>27.5</del> metres. East side, commencing 426.8 metres north
Evans Bay	P10, Monday to Sunday, 8am - 6pm	Coordinates x=1750722.82m, y=5425794.99m), and extending in a northerly direction following the eastern kerb line for 12.0 <del>27.5</del> metres. East side, commencing 426.8 metres north of its intersection with Rata Road (Grid
Evans Bay	P10, Monday to Sunday, 8am - 6pm	Coordinates x=1750722.82m, y=5425794.99m), and extending in a northerly direction following the eastern kerb line for 12.0 <del>27.5</del> metres. East side, commencing 426.8 metres north of its intersection with Rata Road (Grid Coordinates x=1750722.82m,
Evans Bay	P10, Monday to Sunday, 8am - 6pm	Coordinates x=1750722.82m, y=5425794.99m), and extending in a northerly direction following the eastern kerb line for 12.0 <del>27.5</del> metres. East side, commencing 426.8 metres north of its intersection with Rata Road (Grid Coordinates x=1750722.82m, y=5425794.99m), and extending in a
Evans Bay	P10, Monday to Sunday, 8am - 6pm	Coordinates x=1750722.82m, y=5425794.99m), and extending in a northerly direction following the eastern kerb line for 12.0 27.5 metres.East side, commencing 426.8 metres north of its intersection with Rata Road (Grid Coordinates x=1750722.82m, y=5425794.99m), and extending in a northerly direction following the eastern
Evans Bay Parade	P10, Monday to Sunday, 8am - 6pm Mobility parking P90, Monday to	Coordinates x=1750722.82m, y=5425794.99m), and extending in a northerly direction following the eastern kerb line for 12.0 <del>27.5</del> metres. East side, commencing 426.8 metres north of its intersection with Rata Road (Grid Coordinates x=1750722.82m, y=5425794.99m), and extending in a northerly direction following the eastern kerb line for 6.0-metres.
Evans Bay Parade Evans Bay	P10, Monday to Sunday, 8am - 6pm Mobility parking	Coordinates x=1750722.82m, y=5425794.99m), and extending in a northerly direction following the eastern kerb line for 12.0 27.5 metres.East side, commencing 426.8 metres north of its intersection with Rata Road (Grid Coordinates x=1750722.82m, y=5425794.99m), and extending in a northerly direction following the eastern kerb line for 6.0-metres.East side, commencing 432.8 metres north of its intersection with Rata Road (Grid
Evans Bay Parade Evans Bay	P10, Monday to Sunday, 8am - 6pm Mobility parking P90, Monday to	Coordinates x=1750722.82m, y=5425794.99m), and extending in a northerly direction following the eastern kerb line for 12.0 27.5 metres.East side, commencing 426.8 metres north of its intersection with Rata Road (Grid Coordinates x=1750722.82m, y=5425794.99m), and extending in a northerly direction following the eastern kerb line for 6.0-metres.East side, commencing 432.8 metres north of its intersection with Rata Road (Grid Coordinates x=1750722.82m,
Evans Bay Parade Evans Bay	P10, Monday to Sunday, 8am - 6pm Mobility parking P90, Monday to	Coordinates x=1750722.82m, y=5425794.99m), and extending in a northerly direction following the eastern kerb line for 12.0 27.5 metres.East side, commencing 426.8 metres north of its intersection with Rata Road (Grid Coordinates x=1750722.82m, y=5425794.99m), and extending in a northerly direction following the eastern kerb line for 6.0-metres.East side, commencing 432.8 metres north of its intersection with Rata Road (Grid

<u>Add</u> to Schedule B (Class Restricted) of the Traffic Restrictions Schedule

Column One	Column Two	Column Three
Evans Bay Parade	Bus Stop, At All Times	West side, commencing 394 metres south of its intersection with Rata Road (Grid Coordinates x=1750703.99m, y=5425789.89m), and extending in a southerly direction following the western kerb line for 15 meters. Stop # 7550
Evans Bay Parade	Bus Stop, At All Times	Add, west side, commencing 100 metres east of its intersection with Wellington Road (Grid Coordinates x=1750298.09m, y=5425017.21m), and extending in a northerly direction following the western kerb line for 15 metres. Stop # 7552
Evans Bay Parade	Bus Stop, At All Times	East side, commencing 83 metres east of its intersection with Wellington Road (Grid Coordinates x=1750314.81m, y=5425018.91m), and extending in a northerly direction following the eastern kerb line for 15 metres. Stop # 6552
Evans Bay Parade	Bus Stop, At All Times	East side, commencing 420 metres south of its intersection with Rata Road (Grid Coordinates x=1750722.82m, y=5425794.99m), and extending in a southerly direction following the eastern kerb line for 15 meters. Stop # 6550
Evans Bay Parade	Bus Stop, At All Times	East side, commencing 517 metres east of its intersection with Rata Road (Grid Coordinates x=1750722.82m, y=5425794.99m), and extending in a

	northerly direction following the eastern kerb line for 15 metres.
	Stop # 6546

Add to Schedule D (No Stopping) of the Traffic Restrictions Schedule

Column One	Column Two	Column Three
Evans Bay Parade	No Stopping, At All Times	West side, commencing 102 metres north of its intersection with Rata Road (Grid
		Coordinates x= 750703.99m, y=5425789.89m), and extending in a northerly direction following the western kerb line for 56 meters.
Evans Bay	No Stopping, At All	West side, commencing 24 metres north of
Parade	Times	its intersection with Rata Road (Grid Coordinates x= 750703.99m,
		y=5425789.89m), and extending in a
		northerly direction following the western
		kerb line for 43.4 meters.
Evans Bay	No Stopping, At All	West side, commencing 2 metres south of
Parade	Times	its intersection with Rata Road (Grid
		Coordinates x= 750703.99m,
		y=5425789.89m), and extending in a
		southerly direction following the western
		kerb line for 109.0 <del>101.3</del> meters.
Evans Bay	No Stopping, At All	West side, commencing 123.0 116 metres
Parade	Times	south of its intersection with Rata Road
		(Grid Coordinates x= 750703.99m,
		y=5425789.89m), and extending in a
		southerly direction following the western
		kerb line for 62.5 <del>226.3</del> meters.
Evans Bay	No Stopping, At All	West side, commencing 198.0 355.0 metres
Parade	Times	south of its intersection with Rata Road
		(Grid Coordinates x= 750703.99m,
		y=5425789.89m), and extending in a southerly direction following the western
		kerb line for 9.2 40.7 meters.
Evans Bav	No Stopping, At All	West side, commencing 217.2 410.0 metres
Parade	Times	south of its intersection with Rata Road
		(Grid Coordinates x= 750703.99m,
		y=5425789.89m), and extending in a
		southerly direction following the western
		kerb line for 114.4 <del>34.5</del> meters.

Evans Bay	No Stopping, At All	West side, commencing 362.7 458.0 metres
Parade	Times	south of its intersection with Rata Road
		(Grid Coordinates x=1750703.99m,
		y=5425789.89m), and extending in a
		southerly direction following the western
		kerb line for 40.3 <del>30.7</del> meters.
Evans Bay	No Stopping, At All	West side, commencing 418.0 494.7 metres
Parade	Times	south of its intersection with Rata Road
		(Grid Coordinates x=1750703.99m,
		y=5425789.89m), and extending in a
		southerly direction following the western
		kerb line for <mark>35.1</mark> 4 <del>.7</del> meters.
Evans Bay	No Stopping, At All	West side, commencing 465.2 529.4 metres
Parade	Times	south of its intersection with Rata Road
		(Grid Coordinates x=1750703.99m,
		y=5425789.89m), and extending in a
		southerly direction following the western
		kerb line for 31.5 7.2 meters.
Evans Bay	No Stopping, At All	West side, commencing 536.0 542.6 metres
Parade	Times	south of its intersection with Rata Road
		(Grid Coordinates x=1750703.99m,
		y=5425789.89m), and extending in a
		southerly direction following the western
		kerb line for <mark>7.2 <del>28.6</del> meters.</mark>
Evans Bay	No Stopping, At All	West side, commencing 555.2 583.2 metres
, Parade	Times	south of its intersection with Rata Road
		(Grid Coordinates x=1750703.99m,
		y=5425789.89m), and extending in a
		southerly direction following the western
		kerb line for 22.6 <del>5.2</del> meters.
Evans Bay	No Stopping, At All	West side, commencing 589.8 594.4 metres
, Parade	Times	south of its intersection with Rata Road
		(Grid Coordinates x=1750703.99m,
		y=5425789.89m), and extending in a
		southerly direction following the western
		kerb line for 5.1 <del>36.4</del> meters.
Evans Bay	No Stopping, At All	West side, commencing 600.9 644.0 metres
Parade	Times	south of its intersection with Rata Road
		(Grid Coordinates x=1750703.99m,
		y=5425789.89m), and extending in a
		southerly direction following the western
		kerb line for 14.3 <del>8.6</del> meters.
Evans Bay	No Stopping, At All	West side, commencing 627.2 658.6 metres
Parade	Times	south of its intersection with Rata Road
FUIUUE	1111103	(Grid Coordinates x=1750703.99m,
		•
		y=5425789.89m), and extending in a
		southerly direction following the western
		kerb line for 10.0 4 <del>.2</del> meters.

Evans Bay	No Stopping, At All	West side, commencing 650.3 494.7 metres
Parade	Times	south of its intersection with Rata Road
		(Grid Coordinates x=1750703.99m,
		y=5425789.89m), and extending in a
		southerly direction following the western
		kerb line for <mark>8.6</mark> <del>4.7</del> meters.
Evans Bay	No Stopping, At All	West side, commencing 665.0 668.8 metres
Parade	Times	south of its intersection with Rata Road
		(Grid Coordinates x=1750703.99m,
		y=5425789.89m), and extending in a
		southerly direction following the western
		<i>kerb line for <mark>4.5</mark> <del>15.0</del> meters.</i>
Evans Bay	No Stopping, At All	West side, commencing 675.5 689.8 metres
Parade	Times	south of its intersection with Rata Road
		(Grid Coordinates x=1750703.99m,
		y=5425789.89m), and extending in a
		southerly direction following the western
		kerb line for 15.0 43.0 meters.
Evans Bay	No Stopping, At All	West side, commencing 696.6 738.8 metres
Parade	Times	south of its intersection with Rata Road
		(Grid Coordinates x=1750703.99m,
		y=5425789.89m), and extending in a
		southerly direction following the western
		kerb line for 43.0 <del>3.6</del> meters.
Evans Bay	No Stopping, At All	West side, commencing 745.7 754.4 metres
Parade	Times	south of its intersection with Rata Road
Fuldue	Times	(Grid Coordinates x=1750703.99m,
		y=5425789.89m), and extending in a
		southerly direction following the western
		, , ,
Evene Davi		kerb line for 3.6 <del>5.2</del> meters.
Evans Bay	No Stopping, At All	West side, commencing 761.4 790.6 metres
Parade	Times	south of its intersection with Rata Road
		(Grid Coordinates x=1750703.99m,
		y=5425789.89m), and extending in a
		southerly direction following the western
		kerb line for 5.2 <del>11.6</del> meters.
Evans Bay	No Stopping, At All	West side, commencing 797.6 808.5 metres
Parade	Times	south of its intersection with Rata Road
		(Grid Coordinates x=1750703.99m,
		y=5425789.89m), and extending in a
		southerly direction following the western
		kerb line for <mark>11.6 <del>6.1</del> meters.</mark>
Evans Bay	No Stopping, At All	West side, commencing 815.5 826.6 metres
Parade	Times	south of its intersection with Rata Road
		(Grid Coordinates x=1750703.99m,
		y=5425789.89m), and extending in a
		•

Europe Davis		
Evans Bay Parade	No Stopping, At All Times	West side, commencing 827.5 844.9 metres south of its intersection with Rata Road
Fulute	Times	(Grid Coordinates x=1750703.99m,
		y=5425789.89m, and extending in a
		,
		southerly direction following the western
France David		kerb line for 12.2 1 <del>2.2</del> meters.
Evans Bay	No Stopping, At All	West side, commencing 845.9 872.1 metres
Parade	Times	south of its intersection with Rata Road
		(Grid Coordinates x=1750703.99m,
		y=5425789.89m), and extending in a
		southerly direction following the western
5		<i>kerb line for 53.1 <u>14.7</u> meters.</i>
Evans Bay	No Stopping, At All	West side, commencing 905.2 893.1 metres
Parade	Times	south of its intersection with Rata Road
		(Grid Coordinates x=1750703.99m,
		y=5425789.89m), and extending in a
		southerly direction following the western
		kerb line for 7.7 <del>34.6</del> meters.
Evans Bay	No Stopping, At All	West side, commencing 922.3 939.8 metres
Parade	Times	south of its intersection with Rata Road
		(Grid Coordinates x=1750703.99m,
		y=5425789.89m), and extending in a
		southerly direction following the western
		<i>kerb line for <mark>6.0 18.1</mark> meters.</i>
Evans Bay	No Stopping, At All	West side, commencing 939.8 metres south
Parade	Times	of its intersection with Rata Road (Grid
		Coordinates x=1750703.99m,
		y=5425789.89m), and extending in a
		southerly direction following the western
		kerb line for 18.0 meters.
Evans Bay	No Stopping, At All	East side, commencing 886 metres south of
Parade	Times	its intersection with Rata Road (Grid
		<i>Coordinates x=1750722.82m,</i>
		y=5425794.99m), and extending in a
		southerly direction following the eastern
		kerb line for 58 meters.
Evans Bay	No Stopping, At All	East side, commencing 830 metres south of
Parade	Times	its intersection with Rata Road (Grid
		Coordinates x=1750722.82m,
		y=5425794.99m), and extending in a
		southerly direction following the eastern
		kerb line for 40.8 meters.
Evans Bay	No Stopping, At All	East side, commencing 430 metres south of
Parade	Times	its intersection with Rata Road (Grid
		Coordinates x=1750722.82m,
		y=5425794.99m), and extending in a
		, , , , , , , , , , , , , , , , , , , ,
		southerly direction following the eastern

Evans Bay Parade	No Stopping, At All Times	East side, commencing 327.0 315.0 metres south of its intersection with Rata Road
		(Grid Coordinates x=1750722.82m,
		y=5425794.99m), and extending in a
		southerly direction following the eastern
		kerb line for 84.5 102.0 meters.
Evans Bay	No Stopping, At All	East side, commencing 122 metres south of
Parade	Times	its intersection with Rata Road (Grid
		Coordinates x=1750722.82m,
		y=5425794.99m), and extending in a
		southerly direction following the eastern
		kerb line for 156 meters.
Evans Bay	No Stopping, At All	East side, commencing 8 metres south of
Parade	Times	its intersection with Rata Road (Grid
		Coordinates x=1750722.82m,
		y=5425794.99m), and extending in a
		southerly direction following the eastern
		kerb line for 105 meters.
Evans Bay	No Stopping, At All	East side, commencing 142 metres north of
Parade	Times	its intersection with Rata Road (Grid
		Coordinates x=1750722.82m,
		y=5425794.99m), and extending in a
		northerly direction following the eastern
		kerb line for 71.4 meters.
Evans Bay	No Stopping, At All	East side, commencing 245 metres north of
Parade	Times	its intersection with Rata Road (Grid
		Coordinates x=1750722.82m,
		<del>y=5425794.99m), and extending in a</del>
		northerly direction following the eastern
		kerb line for 4.2 meters.
Evans Bay	No Stopping, At All	East side, commencing 255 metres north of
<del>Parade</del>	<del>Times</del>	its intersection with Rata Road (Grid
		<del>Coordinates x=1750722.82m,</del>
		y=5425794.99m), and extending in a
		<del>y=5425794.99m), and extending in a</del>
Evans Bay	No Stopping, At All	<del>y=5425794.99m), and extending in a</del> northerly direction following the eastern
Evans Bay Parade	No Stopping, At All Times	y=5425794.99m), and extending in a northerly direction following the eastern kerb line for 6.3 meters.
		y=5425794.99m), and extending in anortherly direction following the easternkerb line for 6.3 meters.East side, commencing 318 metres north of
-		y=5425794.99m), and extending in anortherly direction following the easternkerb line for 6.3 meters.East side, commencing 318 metres north ofits intersection with Rata Road (Grid
-		y=5425794.99m), and extending in anortherly direction following the easternkerb line for 6.3 meters.East side, commencing 318 metres north ofits intersection with Rata Road (GridCoordinates x=1750722.82m,
-		y=5425794.99m), and extending in anortherly direction following the easternkerb line for 6.3 meters.East side, commencing 318 metres north ofits intersection with Rata Road (GridCoordinates x=1750722.82m,y=5425794.99m), and extending in a
-		y=5425794.99m), and extending in anortherly direction following the easternkerb line for 6.3 meters.East side, commencing 318 metres north ofits intersection with Rata Road (GridCoordinates x=1750722.82m,y=5425794.99m), and extending in anortherly direction following the eastern
Parade	Times	y=5425794.99m), and extending in anortherly direction following the easternkerb line for 6.3 meters.East side, commencing 318 metres north ofits intersection with Rata Road (GridCoordinates x=1750722.82m,y=5425794.99m), and extending in anortherly direction following the easternkerb line for 36.1 42.4 meters.
Parade Evans Bay	Times No Stopping, At All	y=5425794.99m), and extending in a northerly direction following the eastern kerb line for 6.3 meters.East side, commencing 318 metres north of its intersection with Rata Road (Grid Coordinates x=1750722.82m, y=5425794.99m), and extending in a northerly direction following the eastern kerb line for 36.1 42.4 meters.East side, commencing 449 metres north of
Parade Evans Bay	Times No Stopping, At All	y=5425794.99m), and extending in a northerly direction following the eastern kerb line for 6.3 meters.East side, commencing 318 metres north of its intersection with Rata Road (Grid Coordinates x=1750722.82m, y=5425794.99m), and extending in a northerly direction following the eastern kerb line for 36.1 42.4 meters.East side, commencing 449 metres north of its intersection with Rata Road (Grid
Parade Evans Bay	Times No Stopping, At All	y=5425794.99m), and extending in a northerly direction following the eastern kerb line for 6.3 meters.East side, commencing 318 metres north of its intersection with Rata Road (Grid Coordinates x=1750722.82m, y=5425794.99m), and extending in a northerly direction following the eastern 

Absolutely Positively Wellington City Council Me Heke Ki Pöneke

Evans Bay	No Stopping, At All	East side, commencing 507 metres north of
Parade	Times	its intersection with Rata Road (Grid
		Coordinates x=1750722.82m,
		y=5425794.99m), and extending in a
		northerly direction following the eastern
		kerb line for 17.0 meters.
Evans Bay	No Stopping, At All	East side, commencing 532 metres north of
Parade	Times	its intersection with Rata Road (Grid
		Coordinates x=1750722.82m,
		y=5425794.99m), and extending in a
		northerly direction following the eastern
		kerb line for 29.8 meters.
Evans Bay	No Stopping, At All	East side, commencing 648 metres north of
Parade	Times	its intersection with Rata Road (Grid
		Coordinates x=1750722.82m,
		y=5425794.99m), and extending in a
		northerly direction following the eastern
		kerb line for 46.4 meters.

<u>Add</u> to Schedule G (Give Way & Stop) of the Traffic Restrictions Schedule

Column One	Column Two	Column Three
Evans Bay Parade	Give Way & Stop, At All Times	Commencing 529 metres north of its intersection with Rata Road (Grid Coordinates x= 750703.99m, y=5425789.89m).
Evans Bay Parade	Give Way & Stop, At All Times	<i>y=5425785.8911).</i> <i>Commencing 513 metres north of its</i> <i>intersection with Rata Road (Grid</i> <i>Coordinates x= 750703.99m,</i> <i>y=5425789.89m).</i>
Evans Bay Parade	Give Way & Stop, At All Times	Commencing 338.7 281.0 metres north of its intersection with Rata Road (Grid Coordinates x= 750703.99m, y=5425789.89m).
Evans Bay Parade	Give Way & Stop, At All Times	Commencing 328.7 267.0 metres north of its intersection with Rata Road (Grid Coordinates x= 750703.99m, y=5425789.89m).
Evans Bay Parade	Give Way & Stop, At All Times	Commencing 188 metres north of its intersection with Rata Road (Grid Coordinates x= 750703.99m, y=5425789.89m).
Evans Bay Parade	Give Way & Stop, At All Times	Commencing 174 metres north of its intersection with Rata Road (Grid Coordinates x= 750703.99m, y=5425789.89m).

Evans Bay Parade	Give Way & Stop, At All Times	Commencing 95 metres south of its intersection with Rata Road (Grid Coordinates x= 750703.99m, y=5425789.89m).
Evans Bay Parade	Give Way & Stop, At All Times	Commencing 112 metres south of its intersection with Rata Road (Grid Coordinates x= 750703.99m, y=5425789.89m).

#### Add to Schedule H (Pedestrian Crossings) of the Traffic Restrictions Schedule

Column One	Column Two	Column Three
Evans Bay Parade	Pedestrian Crossings, At All Times	Commencing 521 metres north of its intersection with Rata Road (Grid Coordinates x= 750703.99m, y=5425789.89m).
Evans Bay Parade	Pedestrian Crossings, At All Times	Commencing 333.7 274.0 metres north of its intersection with Rata Road (Grid Coordinates x= 750703.99m, y=5425789.89m).
Evans Bay Parade	Pedestrian Crossings, At All Times	Commencing 181 metres north of its intersection with Rata Road (Grid Coordinates x= 750703.99m, y=5425789.89m).
Evans Bay Parade	Pedestrian Crossings, At All Times	Commencing 104 metres south of its intersection with Rata Road (Grid Coordinates x= 750703.99m, y=5425789.89m).

#### Add to Schedule I (Cycle Lanes) of the Traffic Restrictions Schedule

Column One	Column Two	Column Three
Evans Bay Parade	Cycle Lanes, At All Times	East side, commencing 10 metres east of its intersection with Wellington Road and extending in a northerly direction following the eastern side for 1702 metres.

Column One	Column Two	Column Three
<del>Evans Bay</del> <del>Parade</del>	<del>P60, At All Times</del>	West side, commencing 238 metres north of its intersection with Rata Road and extending in a northerly direction following the western kerb line for 19 metres.
<del>Evans Bay</del> <del>Parade</del>	P10 Loading Zone, At All Times	West side, commencing 232.5 metres north of its intersection with Rata Road (Grid Coordinates x=1750712.59m, y=5425815.80m), and extending in a northerly direction following the western kerb line for 5.5 metres.
Evans Bay Parade	P120, Monday to Sunday, 8am - 6pm	East side, commencing 213 metres north of its intersection with Rata Road and extending in a northerly direction following the eastern kerb line for 30.4 meters.
Evans Bay Parade	P120, Monday to Sunday, 8am - 6pm	East side, commencing 412 metres north of its intersection with Rata Road and extending in a northerly direction following the eastern kerb line for 27.5 metres.

<u>Remove</u> from Schedule A (Time Limited) of the Traffic Restrictions Schedule

<u>Remove</u> from Schedule B (Class Restricted) of the Traffic Restrictions Schedule

Column One	Column Two	Column Three
Evans Bay Parade	Bus Stop, At All Times	West side, commencing 326.5 metres north of its intersection with Rata Road (Grid Coordinates X=1750712.59m, Y=5425815.80m), and extending in a northerly direction following the western kerb line for 12 metres. Stop # 7547
Evans Bay Parade	Bus Stop, At All Times	West side, commencing 176.5 metres west of its intersection with Belvedere Road and extending in a northerly direction following the western kerb line for 16 metres. Stop # 7549
Evans Bay Parade	Bus Stop, At All Times	West side, commencing 571 metres west of its intersection with Wellington Road and extending in a northerly direction following the western kerb line for 12 metres to its intersection with Belvedere Road.

		Stop # 7550 (being moved slightly)
Evans Bay Parade	Bus Stop, At All Times	West side, commencing 377.5 metres west of its intersection with Wellington Road and extending in a northerly direction following the western kerb line for 12 metres. Stop # 7551
Evans Bay Parade	Bus Stop, At All Times	West side, commencing 154 metres west of its intersection with Wellington Road and extending in a northerly direction following the western kerb line for 12 metres. Stop # 7552 (being moved slightly)
Evans Bay Parade	Bus Stop, At All Times	East side, commencing 123 metres east of its intersection with Wellington Road and extending in a northerly direction following the eastern kerb line for 12 metres.
Evans Bay Parade	Bus Stop, At All Times	Stop # 6552 (being moved slightly) East side, commencing 389.5 metres east of its intersection with Wellington Road and extending in a northerly direction following the eastern kerb line for 12 metres. Stop # 6551
Evans Bay Parade	Bus Stop, At All Times	East side, commencing 531.5 metres east of its intersection with Wellington Road and extending in a northerly direction following the eastern kerb line for 12 metres. Stop # 6550 (being moved slightly)
Evans Bay Parade	Bus Stop, At All Times	East side, commencing 767.6 metres east of its intersection with Wellington Road and extending in a northerly direction following the eastern kerb line for 12 metres. Stop # 6549

Evans Bay Parade	Bus Stop, At All Times	East side, commencing 1285.5 metres east of its intersection with Wellington Road and extending in a northerly direction following the eastern kerb line for 12 metres.
Evans Bay Parade	Bus Stop, At All Times	Stop # 6547 East side, commencing 1508 metres east of its intersection with Wellington Road and extending in a northerly direction following the eastern kerb line for 14 metres. Stop #6546

Prepared By:	Ajith Roy	Project Manager, Calibre
On behalf of:	Hilary Fowler	Senior Project Manager, Transport Planning, Wellington City Council Team Leader Transport
Approved By:	Zackary Moodie	Engineering, Wellington City Council

Date: